

ASSET MAPPING & COMMUNITY PROFILES PROJECT

THIRLMERE | LAKESLAND





Wollondilly Shire Council acknowledges the traditional custodians of the land in Wollondilly, the Dharawal and Gundungurra peoples.

We acknowledge the living culture and spiritual connections to the land for the Dharawal and Gundungurra people and all Aboriginal Nation Groups that may have connections to the area; and that Wollondilly is remarkably placed as the intersection of many tribal lands.

We recognise the traditional Custodians who have occupied and cared for this Country over countless generations and celebrate their continuing contributions to the Shire.

We also acknowledge and remember the Dharawal and Gundungurra peoples who were killed in the Appin Massacre on 17 April 1816.

*We acknowledge our continuing collaboration with the Tharawal Local Aboriginal Land Council

Scenic View near Bargo 2 ASSET MAPPING & COMMUNITY PROFILES PROJECT

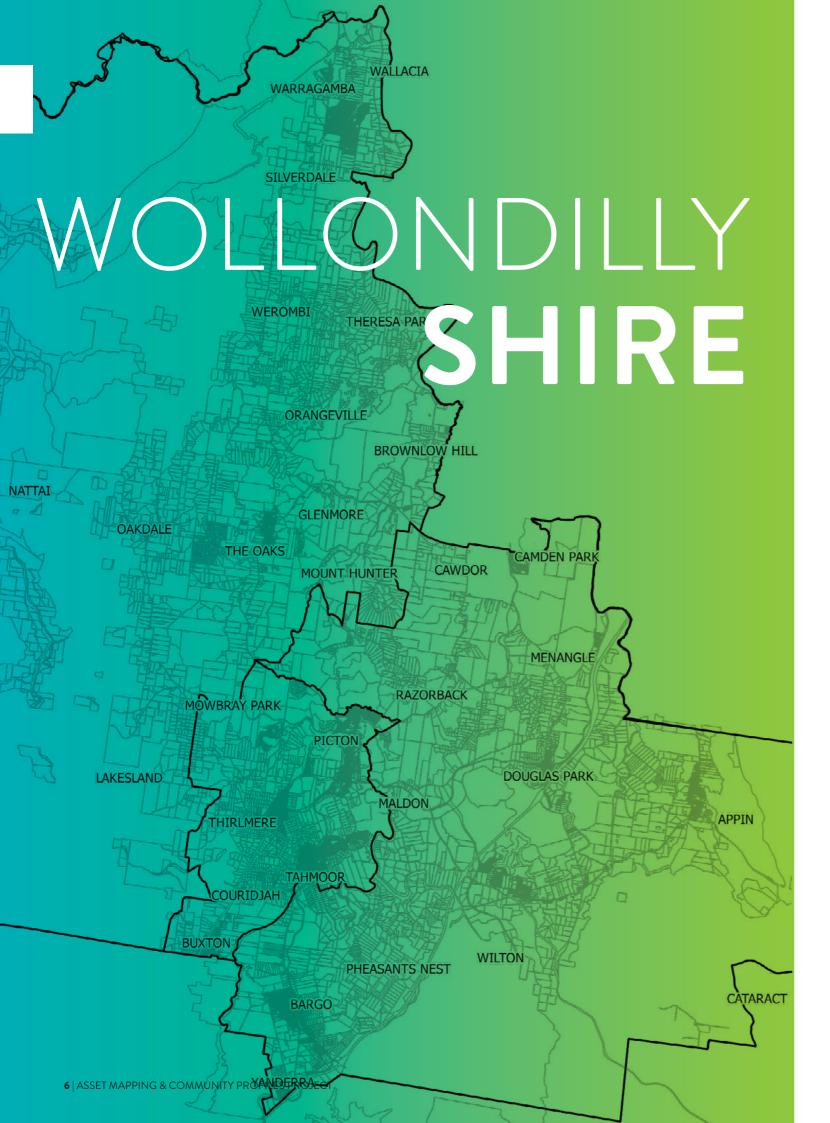




Acknowledgement of Co About Wollondilly Shire Population Data Wollondilly Shire Map **Emergency Services Council Assets** Public Transport Medical Facilities & Pha Neighbourhood Safer Sp About Silverdale, Walla **Population Data** Area Map Areas & Information **Disaster Services** Schools **Childcare Services & Pr Sports Associations Community Association Prominent Businesses** Private Animal Boarding **Council Assets** Neighbourhood Safer Sp **Online Facebook Comm**



Country	3
9	7
	9
	10
	13
	13
	14
armacies	14
Spaces	15
icia & Warragamba	16
	19
	20
	22
	24
	24
reschools	25
	25
ns	26
	26
g Facilities	27
	27
Spaces	27
nunity Forums & Pages	29



WOLLONDILLY

The Wollondilly Shire Local Government Area (LGA) has many unique towns and villages, ranging from Warragamba in the north to Yanderra in the south. The Shire is a large rural area that offers beautiful landscapes and has a strong sense of community spirit.

In 2019/20, the community of Wollondilly was significantly impacted by the Green Wattle Creek bushfire, resulting in the loss of private homes, wildlife, facilities, and hectares of National Park bushland. Following this tragic event, the community faced additional challenges with storm events and flood damage, exacerbating the strain on the community.

In consultation with residents, response agencies, and key stakeholders, Wollondilly Shire Council developed the Activate Wollondilly 2021: Long-Term Recovery and Resilience Plan. This plan aims to assist the community through recovery and resilience building, and it identifies key strategies to support and guide the recovery process.

Asset Mapping was identified as a key strategy to support the implementation of the plan. This document is designed to highlight and inform the community about the facilities and groups available in their local area that can provide help in times of need.

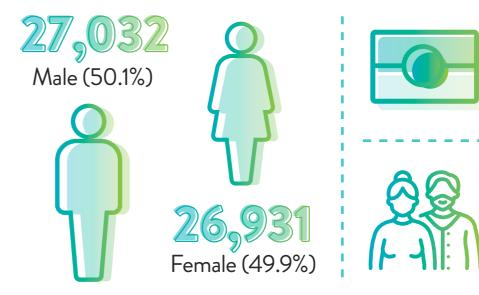
Please Note:

- It is the responsibility of the RFS to identify and communicate evacuation points accordingly during an emergency. These points are often Community Assets and Council will work with the RFS to support accurate communication to the community.
- Evacuation Routes can change during an emergency. It is important to seek current RFS information before taking action.



























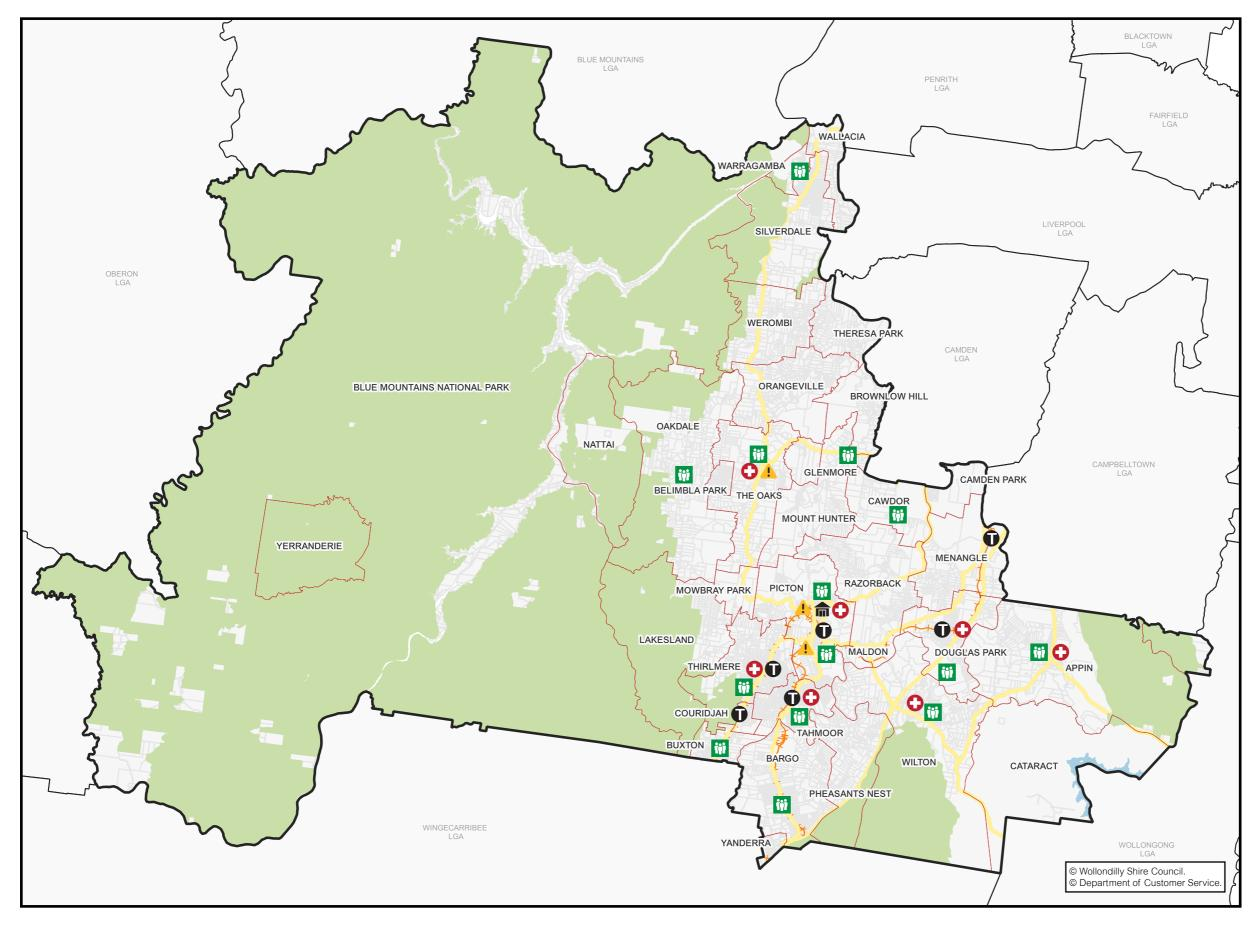






Non-English Speaking (0.6%)

WOLLONDILLY SHIRE MAP



Legend

Council Assets

- Public Transport
- Medical Facilities & Pharmacies
- **iii** Neighbourhood Safer Spaces



Area

Wollondilly

Area

Wollondilly

EMERGENCY SERVICES Information Rural Fire Service - Bushfire Information Line - Ph: 1800 679 737 Rural Fire Service Wollondilly District Office - Ph: (02) 4677 7000 Wollondilly State Emergency Service (SES) Fb: https://www.facebook.com/NSWSESWDY **Picton Police Station** 86 Argyle St, Picton NSW 2571 Ph: (02) 4677 8999 The Oaks Police Station 57 Merlin St, The Oaks NSW 2570 Ph: (02) 4657 1142 **Picton Ambulance Station** 79/81 Old Hume Hwy, Picton NSW 2571

65 Bridge Street, Picton, 2571 Ph: 132 500

Camden PAC Office 278 Camden Valley Way NARELLAN 2567 Ph: (02) 4632 4499

Warragamba Police Station 4 Third St, Warragamba NSW 2752 Ph: (02) 4774 1105

COUNCIL ASSETS

The Wollondilly Shire Hall

44-60 Menangle Street, Picton NSW 2571 Ph: (02) 4677 1100 E: council@wollondilly.nsw.gov.au

Wollondilly Library

42 Menangle Street, Picton NSW 2571 Ph: (02) 4677 8300 E: library@wollondilly.nsw.gov.au Fb: https://www.facebook.com/WollondillyLibrary W: http://www.library.wollondilly.nsw.gov.au/home

Wollondilly Shire Council Frank McKay Building, 62-64 Menangle Street, Picton NSW 2571 Ph: (02) 4677 1100 E: council@wollondilly.nsw.gov.au Fb: https://www.facebook.com/wollondilly W: https://www.wollondilly.nsw.gov.au

Information

PUBLIC TRANSPORT		
Area	Information	
Wollondilly	Train Stations: Menangle Park Douglas Park Picton Thirlmere Tahmoor Bargo Yerrinbool	

MEDICAL FACILITIES & PHARMACIES

Information

Wollondilly Medical Centre

Area

Wollondilly

Centre, Shop 16/117 Remembrance Driveway, Tahmoor NSW 2573 Ph: (02) 4607 2905 W: hotdoc.com.au

Wollondilly Specialist Medical Centre

Shop 15, Tahmoor Shopping Village (next to Foodworks), Cnr Remembrance Dr &, Bronzewing St, Tahmoor NSW 2573 Ph: (02) 4683 0070

Thirlmere Pharmacy

29 Oak St, Thirlmere Ph: 4683 2866

Wilton Pharmacy

1 Greenbridge Drive, Wilton Ph: (02) 4630 9333

Priceline Pharmacy Tahmoor

Shop 12 Tahmoor Town Centre, 117 Remembrance Driveway, Tahmoor NSW 2573 Ph: (02) 4681 8713

Picton Discount Drug Store Shop T25-T27/9 Margaret St, Picton NSW 2571 Ph: 4677 1294

Pharmacy 4 Less Tahmoor

Tahmoor Shopping Village 5&6, 161-173 Remembrance Driveway, Tahmoor NSW 2573 Ph: (02) 4681 0224

The Oaks Village Pharmacy

67 John St, The Oaks NSW 2570 Ph: (02) 4657 1387

Appin Compounding Pharmacy

Shop 2/75 Appin Rd, Appin NSW 2560 Ph: (02) 4631 1488

Douglas Park Pharmacy

Shop 2A/147 Camden Rd, Douglas Park NSW 2569 Ph: (02) 4632 8554

Area

St Mary's Towers 415 Douglas Park Drive, Douglas Park

Wilton Community Centre Broughton Street, Wilton

Main Street Appin Appin Road, Appin

Land adjacent to Bargo Hotel 225-227 Great Southern Road, Bargo

Bargo Shops Remembrance Drive, Bargo

Hall within Bargo Showground Radnor Road, Bargo

Buxton Fire Shed West Parade, Buxton

The Oaks Public School John Street. The Oaks

The Oaks Hall Russell Street, The Oaks

Warragamba Public School Hall Weir Road, Warragamba

Oakdale Shops Wollondilly Burragorang Road, Oakdale

> **Oakdale Community Hall** Cnr Egans Road and Burragorang Road, Oakdale

Mt Hunter Community Hall Corner of Burragorang Rd and Clyde Place, Mt Hunter

Cawdor Public School 685 Cawdor Road, Cawdor

Picton High School 480 Argyle Street, Picton

Picton Bowling Club 55-56 Argyle Street, Picton

Carpark between Coles & Council Admin Building Margaret Street, Picton

Tahmoor Town Centre Carpark Cnr of Thirlmere Way and Remembrance Drive, Tahmoor

Wollondilly Youth Hub/ Community Centre Harper Close, Tahmoor

Thirlmere Public School Oaks Street, Thirlmere

Thirlmere Memorial Park Oaks Street, Thirlmere

NEIGHBOURHOOD SAFER SPACES


Information

THIRLMERE & LAKESLAND

Thirlmere is a picturesque village, known for its stunning Thirlmere Lakes and the historic NSW Rail Museum. It hosts NSW's premier steam event, the 'Thirlmere Festival of Steam.' The tight-knit community takes pride in its sense of belonging and strong ties to heritage and natural features. Lakesland, which borders Thirlmere Lakes, boasts a thriving small country village atmosphere. Both Thirlmere and Lakesland share a robust volunteer connection with their local RFS brigades.

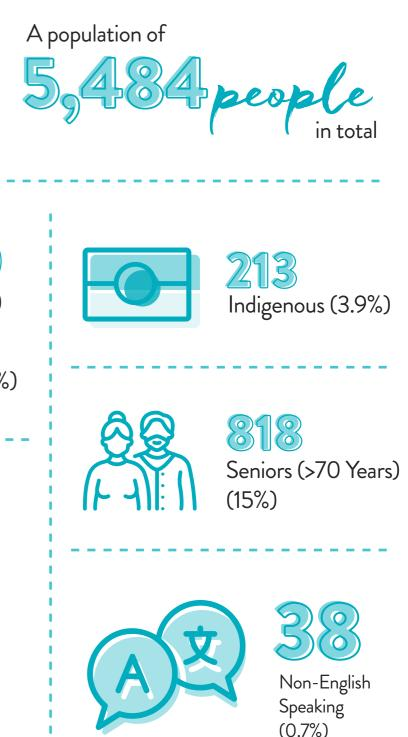
Information contained in this document is derived from Wollondilly Shire Council's Community Strengths and Resources Questionnaire 2023 and is a documentation of community thoughts and opinions. Statistical data is sourced from id.community and is supported by ABS Census data 2021. https://profile.id.com.au/wollondilly/about?WebID=220

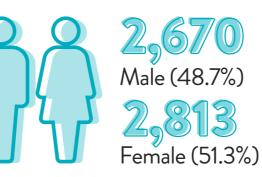




Population Data THIRLMERE LAKESLAND





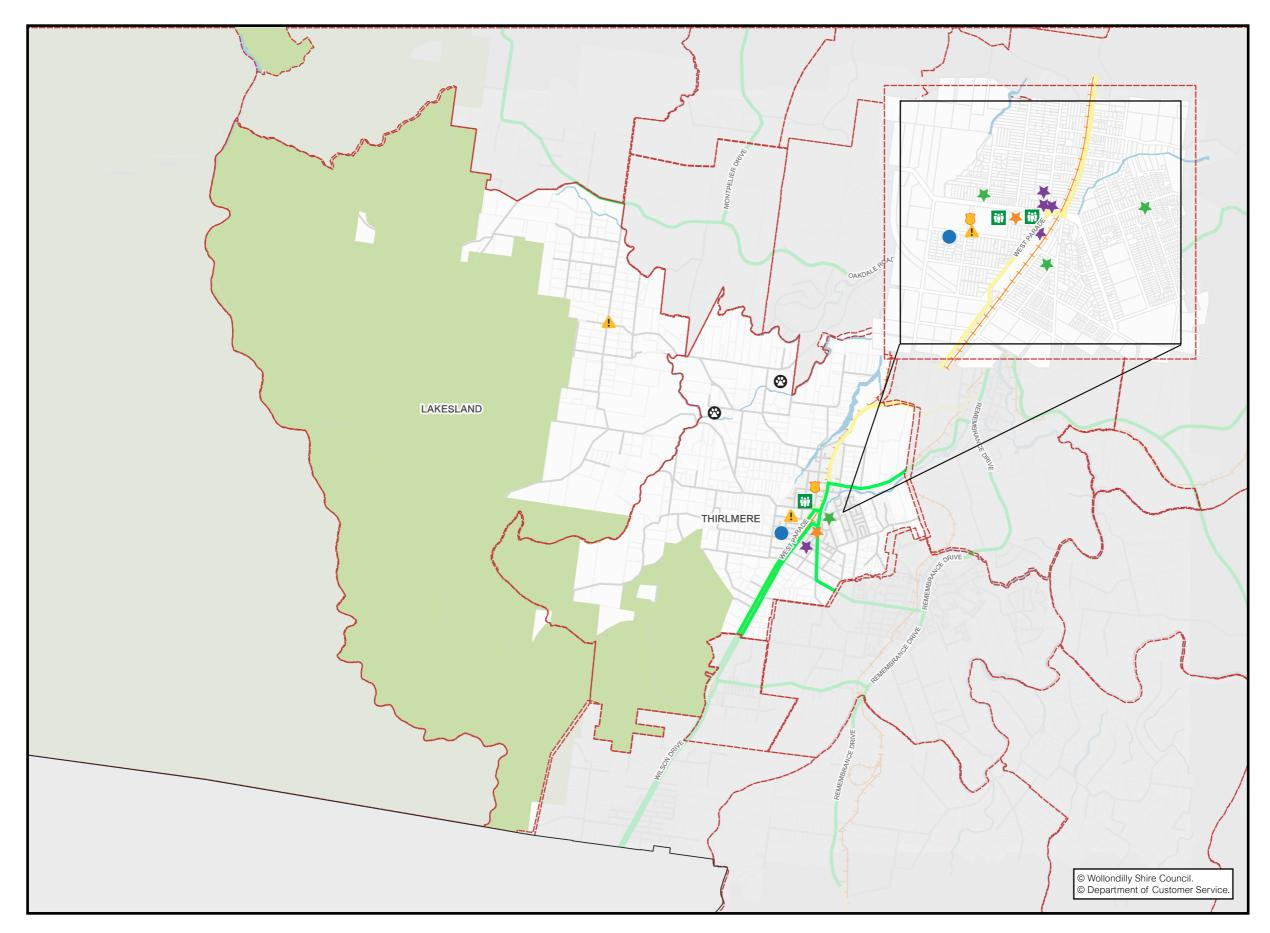




(10.6%)







Legend

¥	Childcare Centres & Preschools
	Community Associations
	Council Assets
	Disaster/Emergency Services
0	Private Animal Boarding Facilities
¥	Prominent Businesses
¥	Schools
	Sports Associations
-	Evacuation Route
ijį	Neighbourhood Safer Spaces

THIRLMERE - LAKESLAND | 21



DISASTER SERVICES		
Area	Information	
	Rural Fire Service - Bushfire Information Line - Ph: 1800 679 737	
	Rural Fire Service Wollondilly District Office - Ph: 4677 7000	
All Areas	Wollondilly State Emergency Service (SES) 65 Bridge Street, Picton, 2571 Ph: 132 500 Fb: https://www.facebook.com/NSWSESWDY	
Thirlmere	Thirlmere Rural Fire Brigade 21 Mason Street, Thirlmere NSW 2572 Ph: (02) 8741 5555 E: thirlmererfsbrigade@gmail.com Fb: https://www.facebook.com/thirlmererfs	
Lakesland	Lakesland Rural Fire Brigade 225 Fergusson Road, Lakesland NSW 2572 Ph: (02) 4734 7777 (District Office) E: captain@lakesland.rfsa.org.au/ or secretary@lakesland.rfsa.org.au Fb: https://www.facebook.com/LakeslandRFS	

SCHOOLS		
Area Information		
Thirlmere	Thirlmere Public School Oaks Road, Thirlmere NSW 2572 Ph: (02) 4681 8476 E: thirlmere-p.school@det.nsw.edu.au	
Lakesland	NIL	

	CHILDCARE SERVICES & PI
Area	Inf
	Step Ahead Kids Early Learning (59 Oaks Street, Thirlmere NSW 257 Ph: (02) 4681 9901 E: stepaheadkids@hotmail.com Fb: https://www.facebook.com/Step W: https://stepaheadkids.com.au
Thirlmere	Thirlmere Education and Care 40 Rita Street, Thirlmere NSW 2572 Ph: (02) 4683 3300 E: thirlmere@educationandcare.org Fb: https://www.facebook.com/thirl W: https://educationandcare.org
	Thirlmere Pegasus Early Education 6 Antill Street, Thirlmere NSW 2572 Ph: (02) 4683 0333 E: pegasuseec@bordernet.com.au Fb: https://www.facebook.com/thirln W: https://thirlmerepegasus.com.au
Lakesland	NIL
	SPORTS ASSOCIATI

Area	
	Thirlmere Tahmoor SRLFC Thirlmere Sports Ground, 22 - Fb: https://www.facebook.com SRLFC/100063654695142/
Thirlmere	Thirlmere Tahmoor JRL Thirlmere Sports Ground, 22-4 E: thirlmereroosters@gmail.co Fb: https://www.facebook.com
	Thirlmere Netball Club Tahmoor Sports Ground, 140 Ph: 0421 714 246 E: peta.paget@optusnet.com.a Fb: https://www.facebook.com
Lakesland	NIL

ESCHOOLS

mation

entre

AheadKidsEarlyLearningCentre

ereeducationandcare

n Centre

ierepegasus

NS

Information

42 Oaks Street Thirlmere NSW 2572 n/people/Thirlmere-Tahmoor-

42 Oaks Street Thirlmere NSW 2572 om n/TTJRL/

Thirlmere Way, Tahmoor NSW 2573

.au n/groups/102772336537299

COMMUNITY ASSOCIATIONS		
Area Information		
Thirlmere	Wollondilly Arts Group W: http://www.wollondillyartsgroup.com.au Fb: https://www.facebook.com/groups/WollondillyArtsGroup Scouts NSW (Thirlmere) Southern Highland Rover Crew Scout Hall, 30 Mason Street, Thirlmere NSW 2572 W: https://nsw.scouts.com.au	
Lakesland	NIL	

PROMINENT BUSINESSES			
Area	Area Information		
	Australia Post – Thirlmere LPO Shop 1/ 13 Oaks Street, Thirlmere NSW 2572 Ph: (02) 4681 8490		
Thirlmere	IGA Thirlmere Lot 110 Westbourne Avenue, Thirlmere NSW 2572 Ph: (02) 4683 1902		
	NSW Rail Museum 10 Barbour Road, Thirlmere NSW 2573 Ph: 1300 1155 99 Fb: https://www.facebook.com/NSWRailMuseum W: https://www.nswrailmuseum.com.au		
	Welcome Inn Hotel 9 Oaks Road, Thirlmere NSW 2572 Ph: (02) 4681 8401 E: info@welcomeinnhotel.com.au Fb: https://www.facebook.com/welcomeinnhotelthirlmere W: https://www.welcomeinnhotel.com.au		
Lakesland	NIL		

	PRIVATE ANIMAL BOARD	
	Area	l li
	Thirlmere	Oaks Hill Arabians Oaks Road, Thirlmere NSW 2572 Ph: 0451 042 164 E: enquiries@oakshillarabians.co Fb: https://www.facebook.com/oa Cedar Rose Agistment & Traini
	289 Mullhollands Road, Thirlmere Ph: 0420 563 408	
	Lakesland	NIL

Area	
Thirlmere	Thirlmere Public School Oaks Street, Thirlmere Thirlmere Memorial Park Oaks Street, Thirlmere
Lakesland	NIL
	COUNCIL ASS
Area	
Thirlmere	NIL
Lakesland	NIL

PRIVATE ANIMAL BOARDING FACILITIES

nformation

om bakshillarabians/

ning ere NSW 2572

NEIGHBOURHOOD SAFER SPACES

Information

SSETS

Information



	ONLINE FACEBOOK COMMU
Area	
All Areas	Macarthur-Wollondilly Comm Fb: https://www.facebook.com Mayor Matt Gould Fb: https://www.facebook.com Picton, Camden and surrour Fb: https://www.facebook.com Picton Wollondilly and Maca Fb: https://www.facebook.com What's Happening in Wollon Fb: https://www.facebook.com Wollondilly Living Fb: https://www.facebook.com Wollondilly Community Livin Fb: https://www.facebook.com Wollondilly Incidents & Alert Fb: https://www.facebook.com Wollondilly Community Noti Fb: https://www.facebook.com Wollondilly Community Noti Fb: https://www.facebook.com Wollondilly Life Fb: https://www.facebook.com Wollondilly Life Fb: https://www.facebook.com
Thirlmere	Thirlmere Community
	Fb: https://www.facebook.com
	Thirlmere Picton Community Fb: https://www.facebook.com
Lakesland	NIL

UNITY FORUMS & PAGES

Information

munity Noticeboard m/groups/1653921468167893/

m/CrMattGould

Inding suburbs Community Page m/groups/861602960581170

carthur Community Noticeboard m/groups/745054278934576/

ondilly om/groups/2853710421546044/

m/groups/wollondillyliving/about/

ving om/groups/973623299396093/

erts m/groups/wollondilly/

ticeboard m/groups/945217202158492/

m/groups/200220494140376/

m/wollondilly

m/Thirlmere-348532927897

ity Group pm/groups/575604505898058

Berrylicious, Thirlmere
30 | ASSET MAPPING & COMMUNITY PROFILES PROJECT



Wollondilly Shire Council

奏

www.wollondilly.nsw.gov.au