

You are invited to attend the next Traffic Committee Meeting:

AGENDA

Traffic Committee Meeting 4 July 2023



Order Of Business

	Reports		
		NEW BUS ZONE REMEMBRANCE DRIVEWAY TAHMOOR	
	General Business		11
	No Ite	ems	



1 REPORTS

1.1 NEW BUS ZONE REMEMBRANCE DRIVEWAY TAHMOOR

File Number: 10623#307

Directorate: Shire Services

EXECUTIVE SUMMARY

Council issued a Development Consent DA/2019/719/1 for a Seniors Housing Development at 20 Rockford Road, Tahmoor. As part of this consent, public transport connection upgrades were imposed to ensure that adequate infrastructure was available to support the increase demands on services.

Council intends to install a new indented bus bay, bus shelter and sign posted bus zone on Remembrance Driveway, south of the Rockford Road intersection, and is seeking approval through the Local Traffic Committee.

RECOMMENDATION

- 1. That the Local Traffic Committee endorse the creation of a new bus zone on Remembrance Driveway, Tahmoor.
- 2. That the Local Traffic Committee endorse the installation of R5-20 Bus Zone signs per the attached plans.

REPORT

Assessment of the seniors housing development at 20 Rockford Road, Tahmoor found that public transport connections where required to support the increase in the demand for services. It has been determined that additional infrastructure is required to support the extension of existing services, being regular public or charter services, or to allow for future services to the development.

A full time bus zone will be established on the eastern side of Remembrance Driveway, adjacent to Stratford House property, within an indented bus bay. The zone will have a minimum length of 30m providing for a 11.5m draw in length, 12.5m stop and a 6m draw out length. The zone is located approximately 60m south of the Rockford Road Intersection.

The design includes an indented bay allowing buses to stop clear of the travel lane. Vehicle parking wall also be permitted within the indented bay however it will not encroach to the bus zone. A bus stop slab, shelter and TSGIs will be installed.

The bus zone is connected by footpath to the Remembrance Driveway and Potters Drive roundabout to the south and footpath to the Rockford Road intersection and Rockford road to the north.

Consultation

There was no public consultation undertaken as part of the bus stop design and location.

Consultation between the developer and Picton Buslines was undertaken to determine the location of the additional bus zone. Council has been consulted for the design of the indented bus bay and shelter.



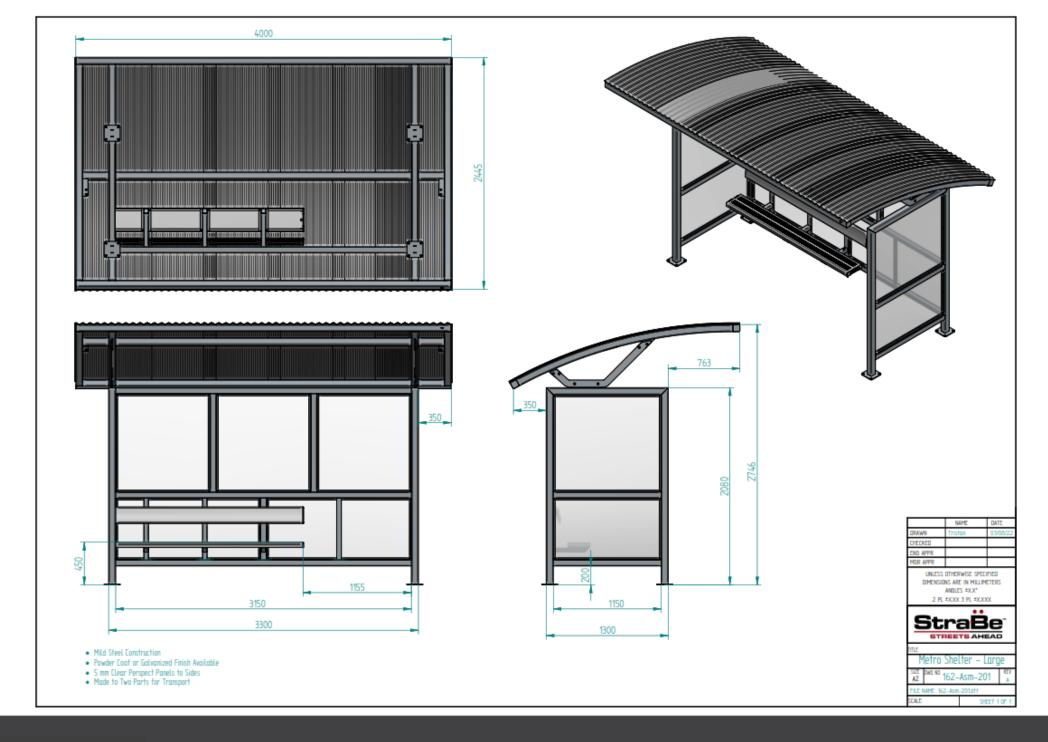
Financial Implications

This matter has no financial impact on Council's adopted budget or forward estimates as the proposal is fully funded by the developer of the land.

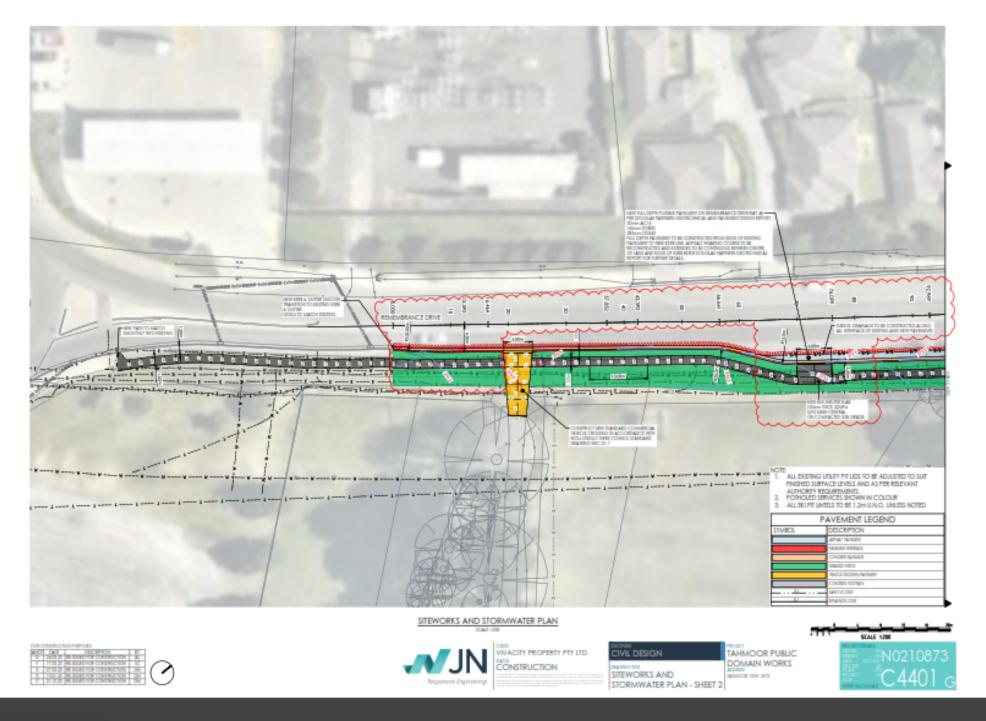
ATTACHMENTS

- 1. Metro Large with curved roofl(2)
- 2. N0210873 C4401 SITEWORKS AND STORMWATER PLAN SHEET 2-G(2)
- 3. N0210873 C4600 SIGNAGE AND LINEMARKING PLAN SHEET 1-D(2)
- 4. N0210873 C4800 BUS BAY LAYOUT PLAN-C_AMENDED NOTATION(2)
- 5. LTC Bus Zone map Remembrance Driveway(2)

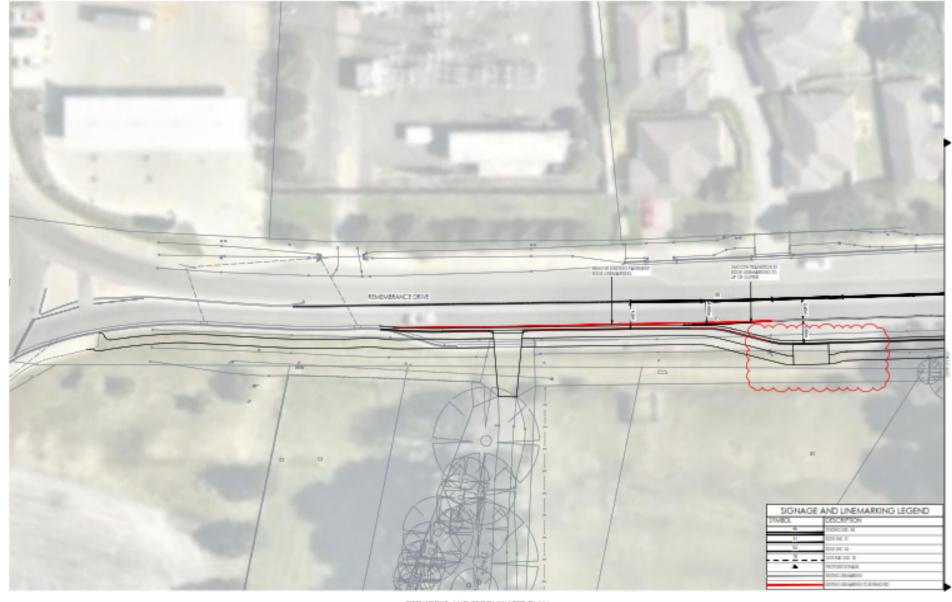












SITEWORKS AND STORMWATER PLAN



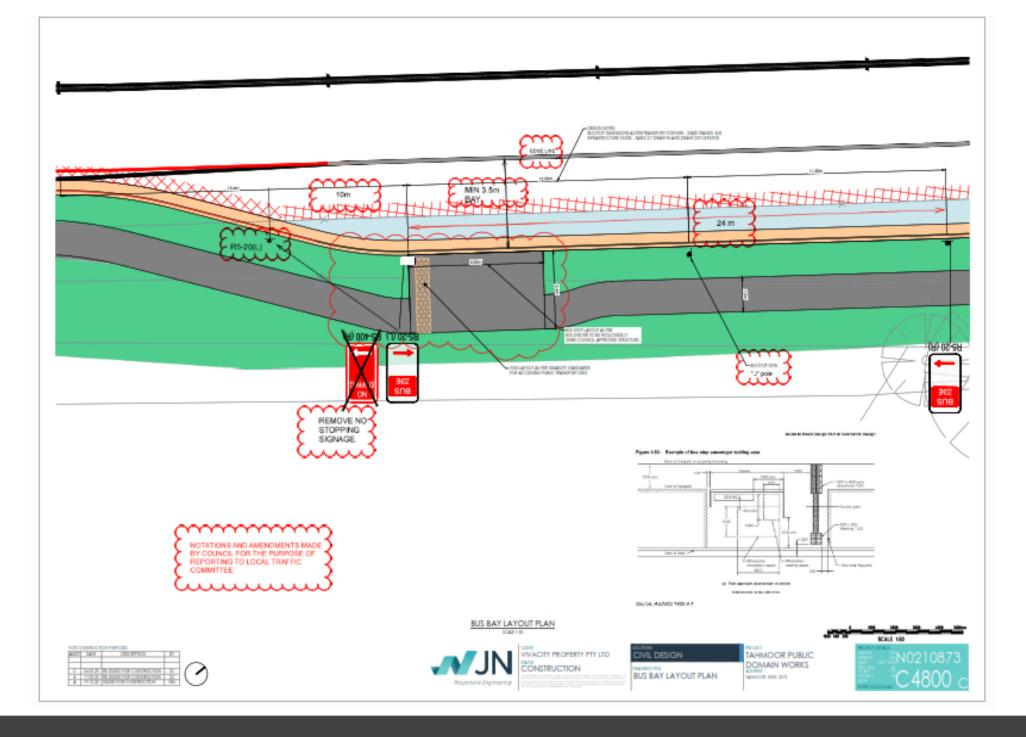
VIVACITY PROPERTY PTY LTD

CIVIL DESIGN
TAHMOOR PUBLIC
DOMAIN WORKS
SIGNAGE AND
LINEMARKING PLAN - SHEET 1











Wollondilly Shire Council

PO Box 21 PICTON NSW 2571 Ph: (02) 4677 1100 Fax: (02) 4677 2339

Web: www.wollondilly.naw.gov.au



© Wollandilly Shire Council. © Department of Customer Service.

White every care is taken to ensure the accuracy of this product, Wollondilly Shire Council and the Local / State / Pederal Government departments and Non-Government organisations whom supply datasets, make no representations or warranties about its accuracy, reliability, completeness or suitability for any particular purpose and disclaims all responsibility and all liability (including without limitation, liability in negligence) for all expenses, losses, damages (including indirect or consequential damage) and costs which you might incur as a result of the product being inaccurate or incomplete in any way and for any reason.

Projection: GDA94 / MGA zone 56

Created By: Ben Gibbons





2 GENERAL BUSINESS

Nil

