

### KEY

$\bigcirc$	Entry Marker Signage
0	Water refill station
	New Tree Planting
	Existing Tree to be Retained
00	Fencing
_/////	Optional future fencing
	Vehicular control
	Existing structure to be removed
	Existing structure to be relocated

1.	New Multipurpose Amenities Building	16
2.	(Pony Clubhouse and Tennis Clubhouse) Retain	17
3.	Primary formed carpark - 53 carpark	18
4.	Secondary formed carpark - 7 carpark	19
5.	Supplementary formed Carparks 90 Degree	20
6.	Parallel parking for cars - 14 carpark	21
7.	Unformed Carpark for horse float	22
8.	Reconfigured and upgraded Tennis Court	23
9.	Upgraded Netball Court x 3	24
10.	(Senior Rugby League Oval) / Special Event Space	25
11.	Junior Rugby League Oval	26
12.	Cricket Pitch and Oval / Special Event Space	27
13.	Re-orientated Cricket Nets	28
14.	(Horse Yard) Retain	29
15.	Pony Club Grounds / Special Event Space	30

Client:

<b>.</b>	(Horse holding enclosure) Retain
<i>.</i>	Spectator seating - Dual facing
8.	Fenced playground for infant and junior
).	Warm Up Area
).	Reinforced Turf Car Park - Overflow
	Two-way Electronic Score Board
	Upgraded larger Skate Park
8.	Upgraded Storage Building - Retain
	Shelters to be retained
).	Reserves bench shelter
).	(Shipping Container) Retain
	Landscape Buffer planting
8.	Tree planting for open sightline

Upgraded Entry Landscape and Signage Upgrade existing crossing Bridge

36.	New Tennis practice wall
37.	Exercise Equipment area
38.	Footpath
39.	Reinforce Avenue of trees
40.	Provisional space for Astr
41.	Controlled access point
42.	Pedestrian link
43.	Off-leash dog exercise ar
44.	Off-leash dog exercise ar

31.

32.

33. 34.

35.

Off-leash dog exercise a 45.

Dudley Chesham Sportsground Master Plan FINAL Adopted 15/04/19 Landscape Master Plan

Wollondilly





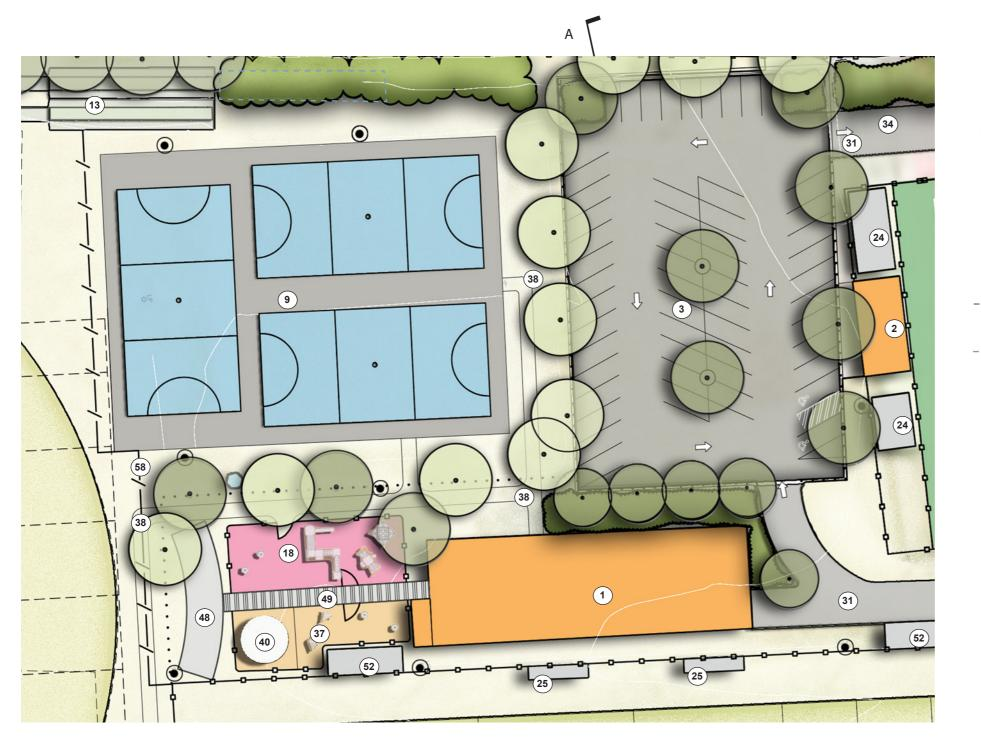
Exercise Equipment area 52. Spectator seating   Footpath 53. Existing fence to be replaced   Reinforce Avenue of trees 55. Eutropy particular storage building	ealed Driveway adangered Ecological Communities ormalised walking and cycling trail ew Exit road ew turning head ew Tennis practice wall	Dog agility equipment Dog water point and Bench seatin Cricket pavilion Shaded breeze way Special events temporary arenas o Pipe existing open stormwater dra	area
Controlled access point   56.   Existing access gate to be relocated Allow for horse float access     Pedestrian link   57.   Horse control point gate (Events only Off-leash dog exercise area - Small dog 58.     Off-leash dog exercise area - big dog   58.   Possible future fencing	potpath inforce Avenue of trees ovisional space for Astronomical observatory ontrolled access point idestrian link ff-leash dog exercise area - Small dog	Spectator seating Existing fence to be replaced Special events floats parking Future permanent storage building Existing access gate to be relocate Allow for horse float access Horse control point gate (Events of	g

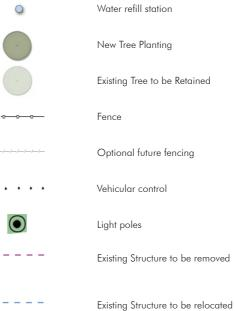
BBQ and Picnic area / Shade Structure

### Scale 1:800 at A1 1:1600 at A3

----- PROPERTY BOUNDARY Total Proposed Parking Spots: 235

# distinctive



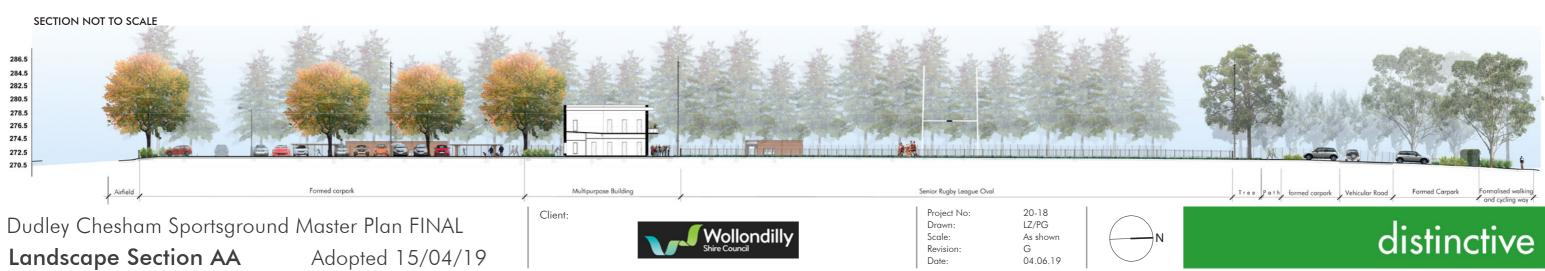


KEY

0

 $oldsymbol{ightarrow}$ 

Detail Zoom in plan Scale 1:250 at A1 1:500 at A3



	1.	New Multipurpose Amenities Building
	2.	(Pony Clubhouse and Tennis Clubhouse) Retain
	3.	Primary formed carpark - 53 carpark
	9.	Upgraded Netball Court x 3
	13.	Re-orientated Cricket Nets
Retained	18.	Fenced playground for infant and junior
	24.	Pergola
	25.	Reserved bench shelter
	31.	Sealed Driveway
	34.	New Exit road
ncing	37.	Exercise Equipment area
	38.	Footpath
	40.	Provisional space for Astronomical observatory
	48.	Cricket pavilion
	49.	Shaded breeze way
	52.	Spectator seating
	58.	Possible future fencing
he remeved		









La Trobe University Sports Park, Melbourne VIC





Multi sport complex Round Rock, Texas USA



Heffron Park, Randwick NSW



Pavilion, Drummoyne Oval NSW



Lions Facility, Mittagong NSW



Willis Park, Oakdale NSW

Dudley Chesham Sportsground Master Plan FINAL Sports Amenities Precedents Adopted 15/04/19





Project No: Drawn: Scale:	20-18 LZ/PG As shown
Revision:	G
Date:	04.06.19

## distinctive





Identifying Signage



11:0

Formed Carparking









Skatepark Facility



Astronomical observatory







20-18
LZ/PG
As shown
G
04.06.19

Client:







## distinctive