

# ACTIVATE WOLLONDILLY 2020

LONG TERM COMMUNITY RECOVERY AND RESILIENCE PLAN



Wollondilly Shire Council acknowledges the traditional custodians of the land in Wollondilly, the Dharawal and Gundungurra peoples.

We acknowledge the living culture and spiritual connections to the land for the Dharawal and Gundungurra people and that Wollondilly is remarkably placed as the intersection of these two tribal lands.

Shire.

We also acknowledge and remember the Dharawal and Gundungurra peoples who were killed in the Appin Massacre on 17 April 1816.

\*We acknowledge our collaboration with the Tharawal Local Aboriginal Land Council

We recognise the traditional Custodians have occupied and cared for this Country over countless generations and celebrate their continuing contribution to the

ACTIVATE WOLLONDILLY 2020 3





ACKNOWLEDGEMENT OF COUNTRY MAYOR'S MESSAGE BACKGROUND TO ACTIVATE WOLLOND INTRODUCTION NATIONAL DISASTER PRINCIPALS RECOVERY CONTEXT COUNCIL'S ROLE IN RECOVERY COMMUNITY ENGAGEMENT LONG TERM ACTION PLAN FOR COMMU SOCIAL RECOVERY ECONOMIC RECOVER BUILT RECOVERY NATURAL RECOVERY

MONITORING AND EVALUATION

	3
	7
DILLY	9
	14
	18
	20
	22
	24
UNITY RECOVERY AND RESILIENCE	29
,	30
/ERY	40
	44
RY	48
OVEMENT WORKING GROUP	53
	56



Magnatiunt ium enem fugiate adiaerro cum aut liquo cones nos et rem qui nam nis es debit dem anda venienihit molupta tiatium inctibustius debis estioss imillaborit liquam es dolupta eperrovit occatissum si verem sum aut laboressedi conectem eum dolore abo. Neque id eatem ra cumetur, optasperis duciumq uiatiamus quis volorep ratquat laut que doluptam re nemosamendae deritempe quiasped que ne niet hic tempe moloratus estisquatis rendunt est, endunt ut endeliam volupta num re voluptam fugia sum faccabo remperum dolore eum ipsande ntotas quam dolupta turem. Liqui des ma et quostem utatur sitin nienistium aut qui optae cum eos repudande nonsenectem arum eium fugias dolorro et, quides in nis quatur, que perro corrovit laccat occae quatibus consed quis accus pero es voloria di officia porem eum velestion et, offici odis debit latur?

Ureperem susam ut volorro esse porescimodi te voles et que dem alique netur, simus, nos eaqui abor aditatur, cum nonsequ assimin isquis que conseditas doloreh enimperepe non ent rendian ducius ullaut ped quae volorepudis idis est ma sed ut estet volupta volupti buscidic to in pa nem que cor molore pa se volore porecusdam, cus excero eossi omnimus nulpa voluptatum facepudamet illupta dipsunt pliquid eliam, ilique nat perum fuga. Sed etus dollis esti vellabo. Upta vendis ex eiciam, quiam, omnis dolo cus, optate commoluptae con ende viditioratia di vereict emolupt aturepra vel etus aut ulla vellut et

Robert Khan Mayor, Wollondilly Shire



## BACKGROUND TO ACTIVATE WOLLONDILLY

In 2016 the Wollondilly local government area experienced a significant storm event. The event caused widespread damage across the Shire, particularly in the Picton CBD where it had a devastating impact on residents, businesses, community facilities and infrastructure.

After the storm event of June 2016 Council set out to improve the preparedness of the community for future natural disasters. Council implemented a series of deliberative engagement strategies to assess Council and community responses to the disaster and to plan for long-term recovery. Information collected was used to develop the 'Activate Wollondilly' Framework.

The Activate Wollondilly Framework is a Council led, strengths based approach to disaster management and preparedness aimed at building resilient, informed and educated communities able to respond and recover from natural and man-made disasters impacting the Wollondilly LGA. The framework enables a review of how Council engages with the community, builds community awareness of disaster management, preparedness and resilience, enhances cooperative responses between agencies that improves functionality, service delivery and achievement of outcomes. The framework ensures emergency management plans are living documents that are updated as lessons are learnt, mitigation strategies are identified and implemented and control measures are put in place ready for future events.

The framework strategically aligns with priority action areas of the National Strategy for Disaster Resilience. It aligns by providing a framework for coordinating effort, understanding and reducing risks, a communication framework through both online channels and paper based resources that builds capacity in a partnership approach and provides reflective processes to evaluate recovery efforts and capabilities.

The Activate Wollondilly Framework will continue to evolve as we experience future disasters and as our community changes. Following the flood and fires of 2016 and 2020 the Wollondilly Local Recovery Plan was reviewed by the Local Recovery and Resilience Committee. The 2020 review ensures that Activate Wollondilly 2020 plan aligns with the NSW State Recovery Plan, Greater Sydney Recovery Plan and the Local Emergency Management Plan.

## FOREWORD

The following document is a Recovery Action Plan which was initiated largely in response to the Green Wattle Creek bushfire which impacted Wollondilly Shire in 2019/2020. The Recovery Action Plan contains a number of short-term actions which council will be undertaking to support the long-term recovery of the shire and build greater resilience towards future disasters. The document highlights the transition from the floods of 2016, subsequent bushfires, drought and Covid-19 pandemic.

The Recovery Action plan details the objectives and actions of the Local Recovery and Resilience Committee in the short, medium and longer term. The Recovery Action Plan enables planning and resource allocation to deliver bushfire recovery initiatives and facilitates communication and engagement with people and communities to engage and support them in their bushfire recovery journey.

## IMPLEMENTATION TIMEFRAME

Immediate Term 0- 6 months Medium Term 6-12 months Longer Term 12+ months

8 | WOLLONDILLY SHIRE COUNCIL

ACTIVATE WOLLONDILLY 2020 9

# ACTIVATE WOLLONDILLY FRAME WOLLONDILLY

RECOVERY COMMENCES WHEN RESPONSE COMMENCES COMMUNITY RECOVERY INFORMATION CENTRE (CRIC)

A

MAYORAL RELIEF FUND

\$

COMMUNITY PREPAREDNESS TOOLKIT

10

İŧİŧİŧ

LOCAL RESILIENCE AND RECOVERY COMMITTEE DELIBERATIVE DIALOGUE DEBRIEFING SESSIONS & RECOMMENDATIONS PAPER FOR IMPROVEMENT

10 | WOLLONDILLY SHIRE COUNCIL

ACTIVATE WOLLONDILLY LONG TERM LOCAL RECOVERY AND RESILIENCE PLAN

ACTIVATE WOLLONDILLY 2020 | 11

## THE COMPONENTS OF THE ACTIVATE WOLLONDILLY FRAMEWORK

#### 1. RECOVERY COMMENCES WHEN RESPONSE COMMENCES

#### 2. MAYORAL RELIEF FUND

Emergency financial support is enabled through the activation of the Mayoral Relief Fund. This fund is immediate and addresses a gap in getting emergency relief out to victims on the ground quickly.

#### 3. COMMUNITY RECOVERY INFORMATION CENTRE (CRIC)

Establishment of an immediate Community Recovery Information Centre (CRIC) with the view of establishing Community-led and driven Community Hubs located in the midst of the affected area.

#### 4. LOCAL RESILIENCE AND RECOVERY COMMITTEE

Supported by a Local Resilience and Recovery Committee who disseminate information, represent community views, identifies needs, and promotes community well-being. The Local Community Recovery & Resilience Committee has representation from community members, service providers and government agencies who work with Council on representing the needs of community and reports to the Local Emergency Management Committee.

#### 5. COMMUNITY PREPAREDNESS TOOLKIT

The toolkit includes information, resources and strategies that will equip Council, stakeholders and residents with information to guide them through steps or sequences that may save their lives, protect their property and develop cohesiveness in recovery after a natural disaster.

#### This includes resources such as:

- Mayor's Relief Fund
- Local Disaster Recovery Plan Toolkit
- How to prepare your family to ensure your safety during a bushfire with links to Local Emergency Agencies
- Wollondilly Emergency Management Guide
- Get Ready Wollondilly
- Get prepared App
- Home Emergency Kit Checklist and
- Emergency information in regards to Fires, Floods, Storm & Tempest, Drought, Key response and Support Agencies; and
- Council Hardship Policy

## 6. DELIBERATIVE DIALOGUE DEBRIEFING SESSIONS AND RECOMMENDATIONS PAPER FOR IMPROVEMENT.

These sessions were with local residents and a variety of local cohorts and stakeholder groups. As a result of the workshops a recommendations paper was produced that informed strategic planning documents and identifies strategies and actions, resources and new policies. These outcomes are incorporated into the review of the Wollondilly Community Strategic Plan, Wollondilly Local Disaster Recovery Plan and the events and initiatives relevant for short, medium and long term recovery into the Activate Wollondilly Long Term Local Recovery and Resilience Plan.

# 7. ACTIVATE WOLLONDILLY LONG TERM LOCAL RECOVERY AND RESILIENCE PLAN.

A Long Term Local Recovery and Resilience Plan is developed after each disaster event and is informed by the deliberative dialogue debriefing sessions, recommendations paper and other feedback received after an event. The Plan guides a strategic and action focused approach to programs, activities and initiatives regarding community recovery and resilience in Wollondilly. The Long Term Local Recovery and Resilience Plan will assist in the pace and speed of recovery and the strategic approach to help community, community groups and business continuity as a result of an event. It is an evolving and living document that is community focused, led, driven and implemented. This plan also links to other Regional and State Recovery Plans.

The Activate Wollondilly framework has been utilised to develop Activate Wollondilly 2020: Long-Term Recovery and Resilience Plan. This plan will guide the recovery work following the Green Wattle Creek bushfire as well as the work Wollondilly Shire Council will undertake to build community resilience for future disasters.

## INTRODUCTION

2019 Wollondilly Shire was in the midst of the worst drought on record. NSW had been declared a state of drought in August, 2018. The low moisture levels created by the prolonged period of drought combined with higher than average temperatures throughout spring and summer in 2019/2020 resulted in intense weather conditions and the worst bushfire season recorded in NSW.

On the 27th November, 2019 a lightning strike ignited the Green Wattle Creek Fire which continued to burn in and around the Wollondilly Shire until the10th February, 2020. The Green Wattle Creek bushfire caused major devastation; 270, 700 hectares of land was burned in Wollondilly, resulting in a burn scar of 63.9%- the fourth highest in Australia for the Black Summer period.

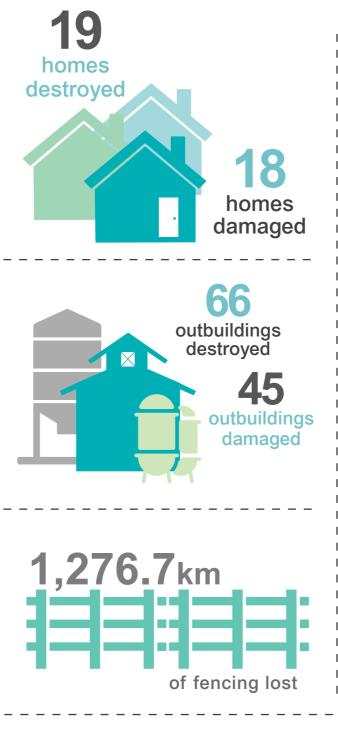
The impact of the Green Wattle Creek bushfire in Wollondilly Shire was devastating. On the 19th December, 2019 NSW two RFS volunteers from Horsley Park; Deputy Captain Geoffrey Keaton and Firefighter Andrew O'Dwyer were killed when their truck rolled over while fighting the Green Wattle Creek bushfire in Buxton. A further eighteen people were injured and seventeen people were rescued in Wollondilly.

Shortly after the Green Wattle Creek Bushfire was declared to be officially extinguished the Wollondilly Shire was affected by flooding. Flooding impacted businesses, residents and public assets, placing further strain on many people across Wollondilly Shire.

This was further exacerbated by the Covid-19 Global Pandemic which started in March, 2020. Many services and businesses including the Recovery and Resilience Hub set-up in Buxton to support residents impacted by the bushfire were forced to close due to NSW Health restrictions. Closures and lock-downs were a further economic set-back for businesses already impacted by the drought, bushfires and floods. For residents the opportunity to connect with other people for support were lost due to lock-downs and fear of contracting Covid-19, community events were postponed and vital repair and rebuild work was delayed for many.

Wollondilly Shire Council has developed Activate Wollondilly 2020: Long-Term Recovery and Resilience Plan to guide recovery work taking place across the shire following a series of disasters including the Green Wattle Creek bushfire, flooding and Covid-19. This plan not only takes into account the devastating impacts of the Green Wattle Creek bushfire, but the cumulative effects of the prolonged drought, flooding and the global pandemic Covid-19.






**33,933** hectares of private land burnt



8 facilities destroyed 3 facilities damaged





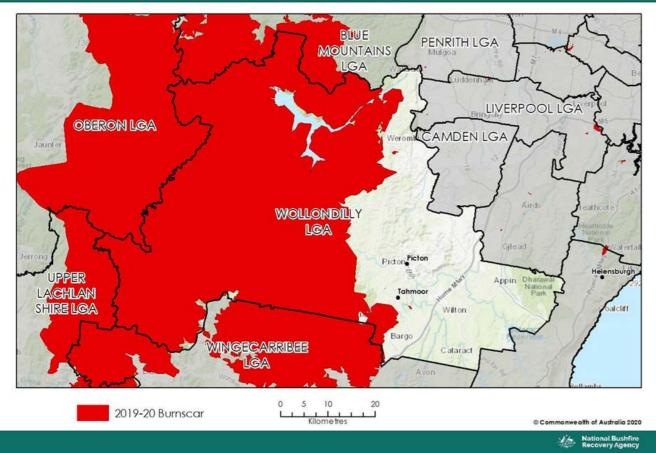
238,849 hectares of National Park burnt

hectares of State Forest burnt

**4,433** hectares of 'Other' land burnt

ACTIVATE WOLLONDILLY 2020 | 15

#### WOLLONDILLY LGA



Map highlighting burn scar following the Green Wattle Creek bushfire in Wollondilly LGA taken from: National Bushfire Recovery Agency 'NSW LGA Profiles' 28.02.2021



## NATIONAL DISASTER RECOVERY PRINCIPLES

In addition to the Activate Wollondilly Framework the Long Term Recovery and Resilience Plan will also be in line with the National Principles of Disaster Recovery. An explanation of these principles and how Wollondilly Shire Council will meet them is outlined below.

PRINCIPAL	HOW WILL WOLLONDILLY SHIRE COUNCIL IMPLEMENT THE PRINCIPLE
PRINCIPLE 1: UNDERSTAND THE CONTEXT Successful recovery is based on an understanding of the community context, with each community having its own history, values and dynamics.	Wollondilly Shire Council has undertaken a number of community engagement activities in the period following the Green Wattle Creek bushfire. Learnings from this engagement will inform Activate Wollondilly 2020 Long- Term Recovery and Resilience Plan. Learnings from previous disaster events in the Wollondilly LGA will also be taken into account.
PRINCIPLE 2: RECOGNISE COMPLEXITY Successful recovery is responsive to the complex and dynamic nature of both emergencies and the community.	<ul> <li>Wollondilly Shire Council will ensure that we are responsive to the dynamic nature of emergencies and the community by:</li> <li>Utilising the Resilience NSW funded CRO position.</li> <li>Ongoing meetings of the Local Recovery and Resilience Committee.</li> <li>Maintaining Council Recovery team representation on the Local Emergency Management Committee.</li> <li>Ongoing community engagement activities.</li> <li>Facilitating interagency meetings.</li> <li>Provision of information and resources.</li> </ul>
PRINCIPLE 3: USE COMMUNITY LEAD APPROACHES Successful recovery is responsive to the complex and dynamic nature of both emergencies and the community.	Community members have been involved in the development of Activate Wollondilly 2020 through our Local Recovery and Resilience Committee and the Working Group. Council will continue to deliver recovery projects to empower community members and build community capacity. Asset mapping including the identification of community leaders. Providing opportunities for volunteer training. Developing a Community Led Recovery Hub Toolkit.
PRINCIPLE 4: COORDINATE ALL ACTIVITIES Successful recovery requires a planned, coordinated and adaptive approach, between community and	Wollondilly Shire Council hosts a monthly Recovery and Resilience committee which involves a broad range of stakeholders and aims to ensure a coordinated approach to recovery activities. We also attend a variety of external

recovery meetings for this purpose.

#### PRINCIPAL

#### **PRINCIPLE 4: COORDINATE ALL ACTIVITIES**

Successful recovery requires a planned, coordinated and adaptive approach, between community and partner agencies, based on continuing assessment of impacts and need.

#### PRINCIPLE 5: COMMUNICATE EFFECTIVELY

Successful recovery is built on effective communication between the affected community and other partners.

#### PRINCIPLE 6: RECOGNISE AND BUILD CAPACITY

Successful recovery recognises, supports and builds on individual, community and organisational capacity and resilience.

of impacts and need.

partner agencies, based on continuing assessment

#### HOW WILL WOLLONDILLY SHIRE COUNCIL IMPLEMENT THE PRINCIPLE

Wollondilly Shire has established relationships with a variety of stakeholders to partnerships with:

- Recovery Support Service
- Resilience NSW
- South-West Sydney Local Health District
- Local community groups and organisations
- Tharawal Aboriginal Land Council.
- Red Cross
- Greater Health and Wellbeing Sub-Committee
- Bushfire Mental Health Steering Committee (Wollondilly and Wingecarribee)
- Wollondilly Health Alliance

Wollondilly Shire Council utilises a number of communication methods to ensure that we are communicating effectively in the recovery space. These include:

- Community Recovery officer who can act as a key point of contact between residents and various teams within council.
- Resource library in the library foyer.
- Social media including Facebook, Twitter and Youtube.
- Communications team who manage many tasks associated with provision of information, promotion and community engagement.
- Dedicated Web Pages on our website including 'Emergencies' and 'Have You Been Affected by Fire'.
- Hosting a variety of meetings including a Bushfire Awareness Working Group, Local Recovery and Resilience Committee and
- Emergency Management Toolkit.
- Bushfire Mental Health Steering Committee
- Community Outreach including the Dilly Wanderer and Mobile Libraries. In 2021 Council will be developing a Mobile Recovery and Resilience Hub vehicle to enhance our outreach work.

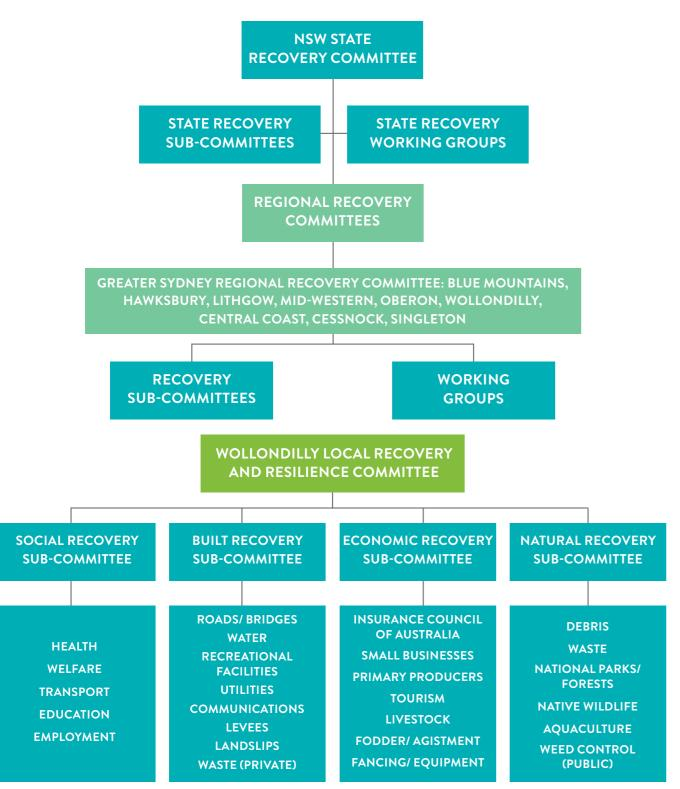
Wollondilly Shire Council utilises an Asset Based Community Development model that seeks to identify existing assets and community leaders and provide capacity building opportunities where possible.

Council recognises the importance of community leading their own recovery and will seek to provide opportunities for feedback, leadership, education and valued project roles wherever possible.

An Asset Mapping and Community profile project being
 implemented in 2021 utilising BCRRF Stream 1 Grant
 funding will support this principle.

## **RECOVERY IN THE BROADER CONTEXT**

Wollondilly Shire Council is part of a broader state and regional recovery structure. In addition to the NSW State Recovery Committee, Wollondilly Shire Council is part of the Greater Sydney Regional Recovery Committee. The structure of these internal and external recovery committees is depicted below.



Social, Built, Economic and Natural Recovery Sub-Committees are enacted as needed. These are not ongoing committees.

### WOLLONDILLY SHIRE COUNCIL'S ROLE IN RECOVERY

Council's, in partnership with State and Federal government, are responsible for contributing to the safety and wellbeing of their communities by participating in local emergency management and recovery efforts.

#### Council's principal roles and responsibilities include:

- Building and promoting disaster resilience
- Systematically taking proper account of risk assessment in land-use planning to reduce hazard risk
- · Representing community interests in emergency management to other spheres of government and contributing to decision-making processes
- Ensuring all requisite local emergency planning and preparedness measures are undertaken
- · Ensuring an adequate local council emergency response capability is in place, including resources for the local volunteers
- Undertaking public education and awareness to support community-preparedness measures
- Participation in recovery operations including leading and participating in recovery committees and coordination,
- Ensuring appropriate local resources and arrangements are in place to provide and support emergency relief and recovery services to communities
- Participating in post-emergency assessment and analysis.
- Delivering services or activities to help restore the community, and
- Engaging with the community and stakeholders to support community-led recovery.

#### **EXTERNAL RECOVERY STAKEHOLDERS**

In addition to Wollondilly Shire Council there are a number of external government and nongovernment organisations that play an essential role in community recovery these stakeholders include:

- Non-Government Organisations.
- Community Groups.
- The South-West Sydney Local Health District.
- Service NSW.
- Services Australia.
- Legal Services.
- Networks and Interagencies.

Council will seek to work alongside and support external groups and organisations to undertake recovery and resilience building work in the Wollondilly Shire wherever possible.



## COMMUNITY **ENGAGEMENT**

To ensure that the Activate Wollondilly 2020 Long-Term Recovery and Resilience Plan is informed by the needs of the community a number of community engagement activities have been undertaken including:

- Reinstatement of the Local Recovery and Resilience Committee.
- · Deliberative engagement: two series of community debriefing forums facilitated by Disaster Recovery Expert Anne Leadbeater.
- Greater Sydney Outreach Survey.
- Ongoing Community Sentiment Surveys.

#### LOCAL RECOVERY AND RESILIENCE COMMITTEE

The Local Recovery and Resilience Committee was established as part of the Activate Wollondilly Framework. The committee was re-instated when the Green Wattle Creek bushfire began impacting Wollondilly Shire and the first meeting of the re-instated committee was held on Monday 16th December, 2019. The Terms of Reference was reviewed to ensure that the committee was able to respond to the Green Wattle Creek Bushfire event and that there was a strong community representation.

#### AGENCIES REPRESENTED IN THE LOCAL RECOVERY AND RESILIENCE COMMITTEE

The following community members and organisations have had or currently have representation on the Local Recovery and Resilience Committee.

LOCAL RECOVERY AND RESILIENCE COMMITTEE MEMBERS				
Community members from across Wollondilly Shire	Wingecarribee Shire Council			
Warragamba Silverdale Neighbourhood Centre	Tharawal Land Council			
Wollondilly Resilience Network	NSW Police (Camden LAC)			
Picton CWA	Wollondilly Local Emergency Management Committee			
St Stephens Thirlmere	Picton Chamber of Commerce			
Community Links Wellbeing	St Vincent de Paul Society			
Rotary Club	Lifeline Macarthur			
Federal MP Angus Taylor's Office	National Bushfire Recovery Agency			
Resilience NSW	South West Sydney Local Health District			
Greater Sydney Committee	South West Sydney Primary Health Network			
Red Cross	Wollondilly Shire Council			
Salvation Army				

NOTE: Other agencies and organisations may have representation in the Local Recovery Committee over time.

#### DELIBERATIVE ENGAGEMENT SESSIONS

Wollondilly Shire Council employed independent disaster recovery expert Anne Leadbeater (OAM) to plan and host two series of community debriefing sessions to gather community feedback and establish the recovery needs of the community.

Anne Leadbeater is a survivor of the 2009 Victorian Black Saturday fires and a consultant who specialises in disaster recovery and community resilience. Ms Leadbeater has worked with communities recovering from drought, fire, flood and cyclone in Victoria, New South Wales, South Australia and Queensland, and in 2014, headed up an international team to evaluate the Christchurch Earthquake Appeal for New Zealand Red Cross. Anne Leadbeater has authored published papers on drought policy, communicating in emergencies, and the role of community leadership in disaster recovery. Deliberative engagement sessions were held in two stages:

#### Stage 1: Review of a Community Recovery Hub Forums

During the Green Wattle Creek bushfire a group of volunteers from the communities of Wollondilly Shire and Wingecarribee Shire set-up a 'Community Recovery Hub'. Wollondilly Shire Council shifted its initial emergency response centre at Council's Administration Building in Picton to the community led recovery hub at Balmoral. This was the first time the community led recovery hub model had been utilised in Wollondilly Shire.

As this was the first time a community led recovery hub model had been used in Wollondilly Shire, it was important to gather community feedback. Three separate forums were held:

- Workshop 1 comprised Hub staff and volunteers
- · Workshop 2 included service providers and agencies and
- Workshop 3 comprised members of the community.

The Purpose of the forums was: "to identify future considerations and lessons learnt about supporting a community recovery hub model".

A hybrid of Zoom and face-to-face sessions were held to ensure that we complied with Covid Safe practices and that the maximum number of people were able to participate.

Following the three workshops the 'Review of Community Recovery Hub Model June 2020' report was finalised and released. This report summarises the feedback gathered about the Community Recovery Hub and made five key recommendations about how recovery centres should operate in future disasters. The five recommendations will be used in the development of Activate Wollondilly 2020: Recovery and Resilience Plan.

#### The five recommendations were:

- recovery hub.
- hub.

1. Framework for Community Recovery Hub: Work with community leaders and recovery agencies to design a framework to support establishment and operation of a community

2. Community Recovery Hub Toolkit: Drawing on previous disaster experience, design and develop a toolkit of resources to support the successful operation of a community recovery

26 WOLLONDILLY SHIRE COUNCIL

- 3. Mapping Community Capacity: Identify community strengths, capabilities, risks and challenges through the development of individual community profiles.
- 4. Community Leadership: Identify and support community leadership in disaster recovery by establishing roles for individuals and groups to be involved in emergency management.
- 5. Donations Management: Work with community groups, service clubs and recovery stakeholders to design a strategy for receiving, coordinating and distributing donated goods within Wollondilly Shire.

#### Stage 2: Green Wattle Creek Bushfire Recovery Actions Review Community Forums

#### Stage 2 involved:

- · Five workshops facilitated by Anne Leadbeater in the bushfire impacted communities of Bargo, Buxton, Oakdale, Warragamba and Picton.
- Focus group at the Yerranderie Community Association meeting.
- Online survey using the Your Say platform on Wollondilly Shire Council's website.

Wollondilly Shire Council received the final report written by Anne Leadbeater from the Green Wattle Creek Bushfire Recovery Actions Review Community Forums. The report makes eight recommendations including:

- 1. Mapping Community Capacity: Identify community strengths, capabilities, risks and challenges through the development of individual community profiles.
- 2. Community Leadership: Identify and support community leadership in disaster recovery by establishing roles for individuals and groups to be involved in emergency management.
- 3. Agency Collaboration: Improve emergency management and resilience outcomes through a supportive and collaborative approach to planning and service delivery.
- 4. Building Preparedness and Resilience: Draw on local knowledge and experience to develop a communication strategy for emergency preparedness, response and recovery.
- 5. Framework for Community Recovery Hub: Work with community leaders and recovery agencies to design a framework to support establishment and operation of a community recovery hub.
- 6. Community Recovery Hub Toolkit: Drawing on previous disaster experience, design and develop a toolkit of resources to support the successful operation of a community recovery hub.
- 7. Donations Management: Work with community groups, service clubs and recovery stakeholders to design a strategy for receiving, coordinating and distributing donated goods within Wollondilly Shire.

### GREATER SYDNEY OUTREACH SURVEY

In partnership with Service NSW and Resilience NSW Wollondilly Shire Council conducted the Greater Sydney Outreach Survey. The purpose of the survey was:

- could support residents in their recovery from the Green Wattle Creek bushfire.
- could help them.

The Greater Sydney Outreach Survey took place between September 2020 and December 2020. The survey was distributed to 155 residents who were impacted by the Green Wattle Creek bushfire including residents who lost their home, residents who suffered damage to their property or business, residents who were evacuated and residents who accessed Wollondilly Shire Council recovery supports in the period following the bushfire. The survey was sent via email and could be completed online or over the phone with a trained Red Cross volunteer.

53 residents participated in the Greater Sydney Outreach survey which has provided Wollondilly Shire Council with further insight to the ongoing recovery needs of residents across Wollondilly Shire. Many respondents were also provided with referrals or information to assist them in their recovery.

## ONGOING CUSTOMER SENTIMENT SURVEYS

Customer sentiment surveys that were undertaken with the broader Wollondilly Community. These surveys gauge the general health and wellbeing of the broader community and asked for feedback about the impact of bushfires, flooding, Covid-19. They also seek to identify the needs of the community and their biggest concerns at the time of being surveyed.



To further understand the needs of the community and identify how we can help you Council

To inform residents about assistance that is available and refer residents to services that



## LONG TERM ACTION PLAN FOR COMMUNITY RECOVERY

The key focus areas of recovery are:



#### **KEY FOR ACTION PLAN**

#### PROJECT STATU

#### PLANNING

Project is currently under investigation with relevent to assess, plan or identify community led opport.

#### ON TRACK

Project is in the process of being implem is on track for completion. No additional act

#### ON-HOLD DUE TO COVID

Project is currently on-hold due to governme on COVID-19 regulations, but planning is still

#### COMPLETE

Project completed. No additional or ongoing a

US SUMMARY	
vant stakeholders tunities and needs	
nented and tion required.	
nent guidance ill taking place.	
action required.	

#### SOCIAL RECOVERY

The Green Wattle Creek bushfire has had a significant social impact on the Wollondilly community. Each individual's experience of the bushfires is as well as their recovery journey will be unique. Some of the social impacts of the Green Wattle Creek bushfire include:

- · Loss of shelter- 19 homes were destroyed and a further eighteen damaged resulting in a number of people being displaced from their homes.
- Psychosocial impact including trauma, stress and anxiety.
- Financial loss and/or hardship.

#### Goals of Community/ Social Recovery Include:

- · Supporting the health and wellbeing of individuals including emotional, spiritual and physical wellbeing.
- To provide immediate support to residents impacted by the Green Wattle Creek bushfire through the establishment of a Recovery Centre.
- To support community members to access the services, financial support and information that they need in a timely manner.
- To ensure that recovery is community led.
- To continue to identify emerging social issues impacting on community wellbeing, recovery and resilience.
- To work collaboratively with a wide range of stakeholders including services, community groups, government agencies and emergency services.
- To work in partnership with community based organisations and services to develop and implement a range of projects that provide psychosocial support and address identified individual and community needs.
- To provide ongoing opportunities for community connection.
- To provide ongoing opportunities for building community capacity, resilience and preparedness.
- To support a regional recovery context whilst maintaining a local focus.

	SOCIAL RECOVERY		
ACTION	DESCRIPTION	IMPLEMENTATION TIMEFRME	STATUS
	<ul> <li>Wollondilly Shire Council will work to ensure that impacted residents have access to the information and services they need to recover. This will be done by:</li> <li>Establishment of a Recovery Hub in the period immediately following the fire. This allowed residents to access immediate financial support and information and to connect with service providers.</li> </ul>		
Assisting Impacted Residents to Access Information and Services	<ul> <li>Providing relevant and timely information to residents in a number of ways including on our website, on social media, via EDMS and newsletters and via the resource hub in the foyer of Council's office in Picton.</li> </ul>	Immediate - Long Term 12 months +	
and Services	<ul> <li>Working closely alongside the Recovery Support Service for Wollondilly-Community Links Wellbeing.</li> </ul>		
	<ul> <li>Maintaining connections with key support services so that council staff can refer residents or provide information as required. This includes welfare agencies, mental health services, housing services, legal services and humanitarian services.</li> </ul>		
Financial Support for Impacted Residents	<ul> <li>186 individuals or families were provided with financial assistance from the Mayor's Relief Fund.</li> <li>Funds utilised for household purchases, replacement of furniture and white goods, clothing, bedding, tree and debris removal, replacement of trees and gardens, fencing, replacement of tools, trailers and vehicles.</li> <li>100% of all donated funds were distributed- a total of \$454,926.</li> </ul>	Immediate - Medium Term 6-12 months Complete	
Support of Community Led Recovery Projects	<ul> <li>Organisational payments of up to\$10,000 were made available to the following organisations for community projects providing targeted support to bushfire impacted residents.</li> <li>Paws Pet Therapy \$8,850 to work exclusively with school students in bushfire impacted communities providing pet therapy.</li> </ul>	Immediate- Medium Term 0-12 months Complete	

	<ul> <li>Community Links Wellbeing \$10,000 to provide mental health supports to children, young people and adults.</li> <li>Our Community Pantry- \$10,000 for hampers for impacted residents.</li> <li>Buxton Community association \$9,968 for the provision of community based activities and events in Buxton.</li> </ul>	Immediate-	Provision of Training for Volunteers and Community Leaders	Wollondilly Shire Council will a a number of training opportun volunteers and community me have an interest in supporting recovery from the Green Watt bushfire and other disasters. T be on topics such as self-care trauma, community engageme psychological first aid.
Support of Community Led Recovery Projects continued	<ul> <li>Picton CWA \$9,350 for resources to support the continuation of the Community Led Hub.</li> <li>Buxton P&amp;C \$10,000 towards the reconstruction of play equipment destroyed at the school.</li> <li>\$10,000 Australian Wildlife Foundation for the regeneration of gardens, picnic areas and facilities.</li> <li>Wollondilly Anglican Church \$10,000 series of community events to facilitate community connection.</li> </ul>	Medium Term 0-12 months Complete	Asset Mapping and Development of Community Profiles	As per the recommendations i Shire Council commissioned re of Community Recovery Hub I 2020' Wollondilly Shire Council asset maps and community pr These resources will not only s development of the Community Toolkit, but also support emerg and identification of community people with an interest in contri recovery activities as a volunter Asset mapping will also identif
Community Recovery Events	<ul> <li>Wollondilly Shire Council will host a number of Community Recovery events which will aim to boost community spirits and provide opportunities for social connection and connection with services. These events will include:</li> <li>Family Fun Days in the bushfire impacted communities of Warragamba and Bargo.</li> <li>Live Music events in the bushfire impacted communities of Oakdale and Buxton.</li> <li>Recurring large scale events Illuminate and the Festival of Steam which will be expanded with the support of bushfire recovery grants.</li> <li>Wollondilly Shire Council will continue to seek out funding opportunities to host community events across the Wollondilly Shire.</li> </ul>	Immediate- Medium Term 0-12 months Complete	Mobile Recovery and Resilience Hub	for development and improven assets across Wollondilly. Wollondilly Shire Council will I a Mobile Recovery and Resilie This vehicle will allow us to pr community outreach support a continues its recovery from th Wattle Creek bushfire. When future disaster events of Mobile Recovery and Resilien be utilised by Wollondilly Shire to provide immediate recovery impacted communities. When the vehicle is not being recovery activities it will be uti provide resilience building act including education and award projects as well as social/ con events. Resilience building pro-
Development of	Wollondilly Shire Council has commissioned Disaster Recovery expert Anne Leadbeater to develop a Community Recovery Hub Toolkit. The Toolkit will provide a framework for the establishment and operation of a	Longer Term 12 months +		place across Wollondilly Shire outreach model. This project has been funded for the Bushfire Recovery and Fund Stream 2.
a Recovery Hub Toolkit	Community Recovery Hub. The toolkit will be localised to the Wollondilly Shire; however, this model will also be able to be shared with other organisations. The development of the toolkit will be informed by the feedback obtained during the review of the Community Recovery Hub forum.	February 2021- March 2022	Support of the Community Led Memorial Playground at Telopea Park	The Telopea Park Memorial P a project led by volunteers fro RFS and involved the constru truck style children's playgrou as a tribute to late RFS volunt O'Dwyer and Geoffrey Keaton

Il be providing unities for nembers who ng community attle Creek a. Training will rre, vicarious ment skills and	Longer Term 12 months + July 2021- June 2022	
s in a Wollondilly l report: 'Review o Model June ncil will develop profiles. r support the ity Recovery Hub rgency planning ity leaders and tributing to teer. tify opportunities ement of existing	Longer Term 12 months + February 2021- June 2022	
Il be developing ilience Hub. provide ongoing t as the shire the Green s occur the ence Hub can ire Council ery support to ng used for utilised to activities areness raising ommunity projects will take ire utilising an ed with a grant nd Resilience	Longer Term 12 months + May 2021- Ongoing	
Playground was rom the Buxton ruction of a fire ound to be built inteers, Andrew on, who tragically	Medium Term 6- 12 Months January 2020- December 5, 2020	

Support of the Community Led Memorial Playground at Telopea Park continued	lost their lives while battling the Green Wattle Creek Bushfire in Buxton in December, 2019. Wollondilly Shire Council provided in-kind project management and financial support totalling \$25,000 towards this project. Other organisations who provided support for the Telopea Park Memorial project included the Hon. Warwick Smith (Australian Capital Equity & Coates Hire), the Rural Fire Service Association, Wingecarribee Shire Council, TRN, Moduplay, Gillie and Marc, AGL, Commonwealth Bank & Picton District CWA, Boral Maldon, Budget Direct Insurance and the Foundation for Rural and Regional Renewal, Gilbert & Roach, Keeley Stone Masons, Coopers Engineering, Lions Tahmoor, Lions Ulladulla, SIMEC, Tahmoor Garden Centre, Macarthur Credit Union and Ulysses Motorcycle Club Macarthur and Wollondilly.	Medium Term 6- 12 Months January 2020- December 5, 2020 Complete		Wellbeing Programs	<ul> <li>Wollondilly Shire Council will with external service provider wellbeing programs for reside include: <ul> <li>The Traxside 'Revive' prosupporting bushfire impate</li> <li>Tuff and Restore program support bushfire impacte women.</li> </ul> </li> <li>Council will also support com Wellbeing initiatives being de organisations in the Wollondill Sydney region through promo identification of suitable comm</li> <li>Wollondilly Shire Council will external service providers and agencies to support isolated of Some isolated communities in</li> </ul>
Local Recovery and Resilience Committee	Wollondilly Shire Council reinstated the 'Local Recovery and Resilience Committee' in November, 2019. This committee is comprised of community members, chambers of commerce members, community based organisations and Wollondilly Shire Council staff. This committee will remain in place, however the Terms of Reference will be reviewed to ensure that the committee continues to meet the needs of the Wollondilly Community. The Terms of Reference review will also ensure that the Committee meets the newly established guidelines regarding 'Community Resilience Networks' which will	Immediate - Long Term 0- 12 months + December 2019- ongoing		Supporting Isolated Communities Supporting Children and Young People	were significantly impacted by Wattle Creek bushfire includin the Burragorang Valley and N Residents in isolated communuties unique barriers to recovery. V Council will continue to provid isolated communities to assiss recovery and disaster resilien Supporting Children and Young to Ensure their Needs are Iden incorporated into recovery plan building and preparedness pro
Preparedness and Resilience Building Exposition	<ul> <li>be released by Resilience Networks which will be released by Resilience NSW in 2021.</li> <li>In 2021 Wollondilly Shire Council will work with Wingecarribee Shire Council and the National Bushfire Recovery Agency to host a Resilience Building and Preparedness Exposition. The exposition will cover topics such as: <ul> <li>Disaster preparedness;</li> <li>Disaster preparedness;</li> <li>Disaster resilient building;</li> <li>Disaster resilient landscaping;</li> <li>Explaining Bushfire Attack Ratings (BAL Ratings);</li> <li>Modifications that can be made to existing homes and properties to improve disaster resilience;</li> <li>Insurance;</li> <li>Wellbeing services; and</li> <li>Continuity planning for businesses.</li> </ul> </li> <li>The exposition will provide a variety of information including key note speakers, information stalls and market stalls.</li> </ul>	Immediate - Long Term 0- 12 months + April 2021- September 2021		Children's Voices	The Wollondilly Children's Voic captures the voices of children been impacted by the Green W Bushfire Event, to ensure child people's wellbeing has been of their perspective incorporated preparedness and recovery in project was funded by a \$15,0 the Rotary Club of Wollondilly delivered in partnership betwe Shire Council and the Rotary of Wollondilly North. The project involved six face-to- across bushfire impacted comm Wollondilly that were hosted us Wanderer van. Workshops were the child librarian, a team of chil and supported by Paws Pet The participated in play activities, sto art activities. The artworks child to share their stories from the file published into a book.

Il be partnering ers to deliver dents. These will rogram acted youth. Im which will ed men and mmunity elivered by other dilly/ Greater notion and	Long Term 12 Months + March 2021-	
Il work alongside nd response I communities. in Wollondilly by the Green ling Yerranderie, Nattai. unities can face Wollondilly Shire ide outreach to ist them in their ence.	Immediate - Long Term 12 Months + Ongoing	
ng People entified and anning, resilience rograms.	Long Term 12 Months + March 2020 Ongoing	
bices Project en that have Wattle Creek ildren and young considered and d into our future initiatives. The ,000 grant from y North and yeen Wollondilly of Club of o-face workshops imunities of sing the Dilly	Medium Term 6 - 12 months June 2020 -	
sing the Dilly ere facilitated by hild psychologists herapy. Children story time and ldren produced fires will be		

			 -		
	The Youth Voices project was developed to support young people impacted by the Green Wattle Creek bushfire. The project was funded by a \$10,000 grant from the Rotary Club of Wollondilly North and delivered in partnership between Wollondilly Shire Council and the Rotary Club of Wollondilly North. The Youth Voices project had five aims:			Development of an Emergency Dashboard/ App	Wollondilly Shire Council will the National Bushfire Recover to develop and implement an dashboard and/or App to effic effectively provide immediate information to residents. Cour investigate existing models a funding opportunities to supp
Youth Voices	<ul> <li>To provide young people with an opportunity for fun and social connectedness.</li> <li>To give young people the opportunity to participate in fun, outdoor activities that promote and build resilience.</li> <li>To introduce children and young people to local mental health supports in a fun and informal way. This has two benefits: it will support us to identify any children or young people who have significant concerns after the bushfires and help develop a pathway for warm referrals to bushfire support services.</li> <li>To provide children with the opportunity to connect with and rebuild trust with the NSW Rural Fire Service and reduce any trauma association that children may</li> </ul>	Medium Term 6- 12 months September 2020 - February 2021 Complete		Advocacy	<ul> <li>Wollondilly Shire Council will advocate on behalf of resider services about the emergence issues of the community.</li> <li>Key issues identified in commengagement which are current Council include: <ul> <li>Improved information shat agencies to overcome base impacted people accession</li> <li>Improved evacuation rout Wollondilly. This includes the state government for of a bypass in Picton.</li> <li>Advocating on behalf of in residents who are facing</li> </ul> </li> </ul>
	<ul> <li>To develop a resource that can be used to educate others about the impact of natural disasters on children and young people.</li> </ul>				<ul> <li>Advocating for improved telecommunications / con outlying villages and tow</li> </ul>
Connect and Interact Wollondilly- Improved Digital	Connect and Interact Wollondilly supports sustained community recovery and resilience by providing public WiFi and interactive kiosks in bushfire impacted communities. Internet connectivity in public spaces provides universal communications access. Connect and Interact Wollondilly will support sustained community recovery and resilience by providing public WiFi and interactive kiosks in bushfire impacted communities. Reliable internet connectivity in public spaces provides communication and information	Long Term 12 Months + May 2021 -		Communities of Interest	Wollondilly Shire Council will creation and continuation of c of interest which will allow res share their knowledge and sk others and connect with other the community. This project w the Bushfire Recovery and Re Stream 1 grant and will support by building individual and con capacity by providing opportu- training and development, ex- information and community con
Communication	An interactive kiosk extends the offering by providing a public information device to deliver location relevant information, advice and warnings. The device can be used to search and obtain information. It will also be used as a community engagement platform to collect feedback and suggestions.	Ongoing		Youth Facilities that Support Wellbeing and Social Connection	Small scale BMX track located Oakdale. This project has been bushfire recovery funding from and Commonwealth grant. This investigation stages and will be 2021/22.

Il work alongside very Agency n emergency iciently and e emergency uncil will and grant port the project.	Long Term 12 Months + March 2021- July 2022	
Il continue to ents and local cy and recovery munity ent priorities for haring between barriers to sing support. utes for es advocating to r the construction Fisolated g unique barriers d bonnectivity in wns.	Immediate - Long Term Ongoing	
Il support the communities esidents to skills, learn from er residents in was funded by Resilience Fund port community ommunity tunities for xchange of connectedness.	Long-Term 12 Months + March 2021 - June 2022	
d at Bargo and en funded by n a joint State is project is in the e implemented in	Long-Term 12 Months + May 2021- June 2022	

Community Education	<ul> <li>Wollondilly Shire Council is proposing a number of community capacity building activities to raise awareness and provide education about disaster preparedness. The goal of these projects is to build community resilience.</li> <li>This will include workshops on topics such as: <ul> <li>Landscaping in a fire risk area.</li> <li>Bushfire awareness.</li> <li>Flood awareness.</li> <li>Preparing your home and business for natural disasters.</li> <li>Architecture and building requirements in high fire risk areas.</li> <li>Indigenous land management practices.</li> </ul> </li> </ul>	Medium - Long Term 6 Months + March 2021 - June, 2022	
Supporting Resilience through Community Connectedness	<ul> <li>There is significant research to show the link between community connectedness and community resilience. Wollondilly Shire Council will continue to support community connectedness through a number of projects and initiatives:</li> <li>Outreach work such as the Dilly Wanderer, Mobile Library and participation at community events.</li> <li>Hosting and participating in networks such as the Community Services Catch-Up, interagency meetings and community committees.</li> <li>Establishing and supporting Communities of Interest.</li> </ul>	Immediate - Long Term Ongoing	
Get Ready Wollondilly	Wollondilly Shire Council has joined the 'Get Ready Council' program. This provides us access to our own 'Get Ready Wollondilly' logo as well as number of Get Ready resources. Get Ready information will be shared on social media throughout the year, in our printed communications including Community Newsletter, rates notices and waste calendars.	Long Term 12 Months + Ongoing	
Additional Facilities for Supporting Community Connectedness	Council will build community resilience by providing additional facilities to encourage community connectedness. This includes Picnic Shelters located in bushfire impacted communities of Bargo and Oakdale and improved signage in smaller villages. This will provide additional opportunities for social interaction and social connectedness.	Long Term 12 Months + May 2021 - June 2022	



ON HOLD ON TRACK

COMPLETE

#### **ECONOMIC RECOVERY**

There are approximately 4,412 local businesses operating in Wollondilly. These businesses provide approximately 14,144 jobs. The Green Wattle Creek bushfire impacted businesses and the economy in numerous ways:

- It is estimated that the Green Wattle Creek bushfire resulted in \$8.1 million worth of damage to the local economy of Wollondilly (NBRA 2021).
- 673 businesses in Wollondilly were approved grants following the Green Wattle Creek bushfire due to being impacted by the fires (NBRA 2021).
- · Several businesses lost assets in the fires including infrastructure, work vehicles, tools, equipment and machinery.
- Many people forced to take time off work to protect their properties or to volunteer with the NSW RFS.

#### The goals for Economic Recovery include:

- To assist local businesses to access the information, services and financial support they need to recover from the Green Wattle Creek bushfire and other recent disaster events.
- To support the businesses in Wollondilly to build their economic resilience.
- To increase tourism and visitor numbers to Wollondilly.
- To encourage residents to shop locally and support local businesses.



	ECONOMIC			
	ACTION	DESCRIPTIC		
	Regional Tourism Bushfire Recovery	Wollondilly Shire Council will Visitor Guide to help increase the area and stimulate the evolution Visitor guide will be in print a format (which will be availab Wollondilly Website). Market indicates that 83% of visitors day trippers or visiting friend as a result the guide will be lifestyle content and visitation		
	Enhancement of Existing Major Events to Increase Visitor Numbers	Wollondilly Shire Council will bushfire recovery grant fund at supporting tourism and ea development to enhance two major events: Illuminate and Steam. The goal will be to in numbers to Wollondilly Shire the local economy.		
	Business Continuity Planning Workshops	Wollondilly Shire Council wil Resilience NSW and other s provide business continuity will help build business resil disasters.		
	Business Concierge	Wollondilly Shire Council will Service NSW Business Conc at Council's Chambers in Pict Business Concierge can prov supports and information inclu- businesses to apply for recov grants. Wollondilly Shire Cour alongside the Business Conc the service to businesses acr		
	Supporting Small Business Recovery	Wollondilly Shire Council wil \$100,000 of bushfire recove funding develop and implem development and tourism pr small business recovery with affected communities.		
	Providing Businesses with Relevant and Timely Information	Wollondilly will continue to pro relevant information to busines Business Wollondilly EDMS, r online alerts and on the Touris section of our website.		

RECOVERY		
N	IMPLEMENTATION TIMEFRME	STATUS
Il develop a se tourism to economy. The and in digital ble on the visit t research s are domestic ds and relatives; a blend of on opportunities.	Long Term 12 Months + March 2020 - July 2021	
Il be utilising ling aimed conomic o of the region's d the Festival of ncrease visitor e and stimulate	Long Term 12 Months + January 2021 - June 2022	
Il partner with services to training. This ience to future	Long Term 12 Months + June 2021- June 2022	
host the cierge program ton. The vide a range of uding assisting very related ncil staff will work cierge to promote ross Wollondilly.	Medium - Long Term 6 Months + Ongoing	
Il utilise ery grant nent economic rojects to support hin bushfire	Long-Term 12 Months + March 2020	
ovide timely and ss through our newsletters, sm and Business	Immediate- Long-Term 12 Months + December 2019 - Ongoing	

Supporting Local Businesses through Grant Projects	<ul> <li>Where possible Wollondilly Shire Council will support local businesses by ensuring that the criteria of grant projects encourages residents to spend money at local businesses. For example:</li> <li>Rotary Regeneration Grants which provided residents with \$300 worth of vouchers to be used at up to six nurseries across Wollondilly Shire.</li> <li>Community Regeneration Small Grants of up to \$2,000. Eligibility criteria is that any purchases or work to be undertaken must be purchased from a Wollondilly supplier.</li> </ul>	by ensuring that the encourages residents businesses. For Grants which rith \$300 worth of at up to six nurseries hire. ation Small Grants bility criteria is that any be undertaken must Wollondilly supplier. will provide a number portunities for young rimary outcome will dge and capacity tively engaged in e bush fires. This will and rejuvenation of	
Strengthening Young People's Employability	Wollondilly Shire Council will provide a number of vocational training opportunities for young people in 2021. It is anticipated that the primary outcome will be the building of knowledge and capacity of young people to be actively engaged in employment following the bush fires. This will assist in the revitalisation and rejuvenation of the economic climate of the Wollondilly Shire.	12 Months + March 2021 -	
Smart Working Hubs	Wollondilly Shire Council will be constructing a Smart Hub in the Wollondilly Shire. This will assist business continuity in the event that workplaces or infrastructure are impacted by disasters by providing an alternative workspace for businesses if needed.	Long-Term 12 Months +	



ON HOLD COMPLETE

ACTIVATE WOLLONDILLY 2020 | 43

#### **BUILT RECOVERY**

In the Green Wattle Creek bushfire the impact on built assets was significant:

- 37 homes were destroyed or damaged.
- 11 facilities destroyed or damaged.
- 111 Outbuildings destroyed or damaged.

#### Goals for Built Recovery include:

- To support residents who lost their homes or were displaced by the Green Wattle Creek bushfire.
- To assist and support residents during the process of rebuilding.
- To reduce the financial hardship of residents who lost their home or outbuildings in the fire.
- To support residents to 'build back better'.
- To promote community resilience by providing education about building a home in bushfire prone areas as well as modifications that make existing homes more bushfire resilient.

BUILT RECOVERY			
ACTION	ACTION DESCRIPTION		STATUS
Waived Fees			
Dedicated Planner/ CertifierWollondilly Shire Council have allocated a Dedicated Planner/ Certifier to assess development applications for homes/ 		Immediate- Long Term 12 Months + January 2020 - ongoing	
		Immediate - Medium Term February 2020 - July 2020	

Workshops/ Webinars	Wollondilly Shire Council has with the 'Australian Institute of to develop a 'Rebuild' webina Webinar was hosted in Dece Future Webinars/ workshops in 2021 and focus on topics in Ratings, building on bushfire landscaping in bushfire prone
Back Creek Culvert, Oakdale	In the flood event of February Back Creek Culvert and a se Burragorang Road, Oakdale away by stormwater resulting closed for an extensive perio culvert and corresponding roa and the road was re-opened This project was made possil \$1.2 million Commonwealth- Recovery Funding Arrangem
Big Hill Road Reconstruction	After the storm/ flood event in Big Hill Road was impacted b Work was undertaken to repa the road in 2020 and work wa in 2021. Following a second r event in March 2021, further I occurred resulting in closure of Investigations into road stabili conducted and a plan for reco be subsequently announced. Big Hill Road was repaired an 2020, however a second land event of March 2021 has clos a second time. The road is cu assessed and a plan develop and reopening of the road.
Sheehy's Creek Road Repairs	Sheehy's Creek Road suffere damage during the Green Wa bushfire and subsequent floor February 2020. This is a signi Sheehy's Creek Road is not of road for Yerranderie Resident for emergency services. The I Valley is at significant risk dur disaster event and Sheehy's of the primary access point to th defend the shire in the event of the Western Side. Wollondilly will continue to seek grant opp major upgrades for this road.

is partnered of Architects' har. The first ember, 2020. s will be hosted including BAL e prone land and he areas.	Medium- Long Term 12 Months + November 2020 - June, 2022	
ry 2020, the ection of e was washed of the road being od of time. The bad were rebuilt d in July, 2020. sible by -State Disaster nents (DRFA)	Immediate - Medium Term February 2020 - July 2020	
n February, 2020 by a landslip. air and reopen as to be ongoing major rainfall landslips have of the road. dilty are being construction will and re-opened in dslip in the storm sed the road for urrently being ped for the repair	Immediate- Medium Term February 2020- Ongoing	
ed significant attle Creek od event of hificant issue as only an access hts, but also Burragorang tring a natural Creek Road is he valley and to to f a threat from y Shire Council oportunities for	Long Term 12 Months + Ongoing	

Improved Digital Communication	Wollondilly Shire Council will improve digital communication through the installation of Smart Message Boards including public WiFi and interactive kiosks in several villages across Wollondilly. This will be undertaken as part of the Connect and Interact Wollondilly project funded by the Bushfire Community Recovery and Resilience Fund Stream 2 Grant.	Long Term 12 Months + May 2021 - Ongoing	
Improved Evacuation Routes	Better planning for adequate evacuation routes has been identified as a critical issue for Wollondilly as a result of the 2020 Green Wattle Creek Fire Event. With over 50,000 people living in Wollondilly Shire on the urban fringe with limited public transport options there is predominately 1 mode of transportation (private vehicle) to evacuate and move. Both the southern and northern ends of our Shire have only 1 access point (dual carriage way – one lane each direction). Wollondilly Shire Council will continue to advocate to Federal and State Government for a bypass to be built in Picton and additional access roads in the Northern and Southern ends of the shire as these will play a critical role in improving evacuation and access points. The Hazard and Emergency Study (HAEMS) which is being undertaken by Wollondilly Shire Council will also consider risks to safe and efficient evacuations and identify areas for improvement.	Long Term 12 Months + Ongoing	
Improved Staging Areas for First Responders	Brimestone Staging Facility – initial consultation and investigation and Yerranderie equipment storage facility investigation and implementation. This will assist emergency services such as RFS and the SES when responding to an emergency in the Burragorang Valley/ Yerranderie. This project is in the investigation stage.	Long Term 12 Months + April 2021 - Ongoing.	



46 | WOLLONDILLY SHIRE COUNCIL PLANNING

ON HOLD ON TRACK

COMPLETE


#### NATURAL RECOVERY

The Green Wattle Creek bushfire had a devastating impact on the natural environment in Wollondilly Shire:

- The Green Wattle Creek bushfire left a burn scar of 270,700 hectares. This equates to 63.9% of the total area of Wollondilly Shire- the fourth highest burn scar in Australia for the Black Summer period.
- 1,337 sq/km of bushlands and forests burnt (84 per cent of bushlands and forests) impacting flora and fauna.
- A large number of damaged trees that fell or needed to be felled as they were dangerous and posed a risk to the community.
- Changes to the natural habitat including increased prevalence of weeds and pests.

#### Goals for Natural Recovery include:

- To ensure public safety by removing dangerous trees on public land and managing roadside vegetation.
- To provide support for regeneration of bushfire affected land.
- To provide support for the recuperation of local ecosystems and wildlife.
- To promote environmental resilience through community education.




	NATURAL RECOVERY		
ACTION	DESCRIPTION	IMPLEMENTATION TIMEFRME	STATUS
Waste Clean-Up	<ul> <li>Due to the significant impact of the bushfire on private land Wollondilly Shire Council provided a number of supports to impacted residents to assist with clean-up after the fires. These supports included:</li> <li>Skip bins bushfire impacted communities to allow for quick and convenient disposal of bushfire related waste.</li> <li>Tip fees were waived for bushfire impacted residents allowing them to dispose of bushfire associated waste.</li> <li>Partnered with Lang O'Rourke to assist residents who experienced loss of homes, outbuilding or structural damage. This included supporting residents to access demolition and clean-up services. Wollondilly Shire Council will continue to support Public Works to assist residents with structural clean-up as required.</li> <li>Additional support was extended to Wingecarribee Shire Council and its residents to assist them in their clean-up from the Green Wattle Creek and Morton bushfires of 2019/ 2020. These costs have since been reimbursed by Wingecarribee Shire Council.</li> <li>Wollondilly Shire Council covered the costs of clean-up and waste management out of existing funds and has claimed reimbursement of these costs from the NSW Government Public Works Advisory.</li> </ul>	Immediate - Medium Term 0- 12 months December 2019 -	
Community Grants	In December, 2020 Wollondilly Shire Council received grant funding from the joint Commonwealth and NSW Government Bushfire Community Recovery and Resilience Fund- Stream 1. This money has been used to set-up a community grants program offering 32 grants of up to \$2,000 to regenerate their bushfire impacted properties. Grants closed on 2/04/2021 and funding will be distributed from May, 2021- December 2021. The purpose of these grants is to support flora and fauna, assist residents to regenerate their gardens after the bushfires and to support the economy of Wollondilly by stimulating local business.	Long Term 12 Months + March 2021 -	

PLANNING

Rotary Grants	In December, 2020 Wollondilly Shire Council partnered with the Picton Rotary Club to deliver a small grant project projects. Small grants were available to residents for purchases relating to regeneration of the natural environment around the home. Twenty residents were allocated \$300 of vouchers that could be used at up to six nurseries across the Wollondilly. The purpose of these grants was to support bushfire impacted residents to regenerate their lost gardens while also supporting local nurseries across Wollondilly who had been impacted by bushfires and other disaster events.	Medium Term 6- 12 Months December 2020 - June 2021	
Community Nursery	Wollondilly Shire Council's Community Nursery is allowing bushfire impacted residents to access twenty free additional native tube stock plants. Impacted residents wishing to access the plants can contact the Community Recovery Officer to access these plants.	nts to Long Term tube 6 Months + hing to ommunity September 2020	
Workshops	Wollondilly Shire Council will be hosting a number of workshops focusing on topics such as regeneration, landscaping in a bushfire prone area and supporting wildlife. These workshops will be funded by the joint Commonwealth and State funded BCRRF Stream 1 grant. Workshops will be delivered across Wollondilly Shire using the Mobile Recovery and Resilience Hub.	Long Term 12 Months + April 2021 - June 2022	
Native seed collection, propagation and Community Workshops	storage alongside community workshops to discuss bushfire resilient strategies for homes and private properties. This project has been funded by the National Bushfire12 Months +March 2021-		
Communities of Interest	Creating and supporting a community of interest with a focus on environmental regeneration and resilience which will allow residents to share their knowledge and skills, learn from others and connect with other residents in the community.	Long Term 12 Months + March 2021 - June, 2022	

Management of Vegetation on Roadsides and in Public Spaces	As a result of the Green Wattle Creek bushfire a number of dangerous trees have been removed. This is an expensive and time consuming project as trees need to be assessed and then trees deemed dangerous need to be removed by suitably qualified professionals. In some cases this involves collaboration with external companies such as Endeavour Energy or contract arborists. Many dangerous trees have already been removed, however more potentially dangerous trees are continuing to be identified and followed by Council's Environment Team. Once dangerous trees are removed, green waste must also be disposed of appropriately. The Green Wattle Creek bushfire and subsequent periods of high rainfall have resulted in an increase of weeds and changes to the natural environment. Plants such as Wattle are currently thriving and posing an issue on roadsides in some bushfire impacted communities. Council will use existing budgets to manage vegetation on roadsides and in public spaces, while also continuing to seek out opportunities for additional funding for	Long Term 12 Months + November 2019 -	
Chainsaw Course	<ul> <li>management of vegetation and removal of green waste.</li> <li>Residents and service providers have regularly given feedback that ongoing clean-up of fallen and felled trees has been a significant issue following the Green Wattle Creek bushfire.</li> <li>Wollondilly Shire Council partnered with TAFE NSW and Habitat for Humanity to secure the 'Statement of Attainment in Chainsaw Operations – Trim and Cut' course which was hosted at Moss Vale TAFE and which was free for residents in the bushfire impacted LGAs of Wollondilly and Wingecarribee.</li> </ul>	Medium - Long Term 12 Months + September 2020 - Ongoing	
	The purpose of the course was to assist Habitat for Humanity to source appropriately trained volunteers to assist in bushfire clean-up, while also providing residents with the skills to safely and efficiently operate a chainsaw.	99	



#### CONTINUOUS IMPROVEMENT WORKING GROUP

As stated above Council's, in partnership with State and Federal government, are responsible for contributing to the safety and wellbeing of their communities by participating in local emergency management and recovery efforts. For this reason Wollondilly Shire Council will utilise a continuous improvement approach to review and enhance Wollondilly Council's disaster recovery work.

After the 2016 storm event that impacted Picton, Wollondilly Shire Council spent a significant amount of time working alongside disaster recovery experts to develop emergency management, recovery and preparedness frameworks. This allowed us to respond very quickly to the Green Wattle Creek bushfire and immediately implement structures, committees and programs such as the Mayor's relief fund that had been established previously.

Recovery from the Green Wattle Creek bushfire has been unique and in many ways unprecedented due to the effect of cumulative events including the draught, bushfires, floods and Covid-19. This has posed new challenges and provided opportunities for learning and further refinement of emergency management and disaster recovery practices.

Wollondilly Shire Council is committed to continuous improvement of our emergency management and disaster recovery practices. We know this will not be the last disaster to occur in Wollondilly Shire Council and that Recovery is a key and ongoing function of council. For this reason the Continuous Improvement Working Group will review our internal policies and procedures, as well as our actions during and following the Green Wattle Creek Bushfire to ensure that we are implementing a best practice approach to emergency management and disaster recovery.

WOLLONDILLY SHIRE COUNCIL				
ACTION	DESCRIPTION	IMPLEMENTATION TIMEFRME	STATUS	
Community Recovery Officer Position	<ul> <li>Wollondilly Shire Council has employed a Community Recovery Officer with funding from Resilience NSW. This is a twelve month position.</li> <li>The CRO is embedded in Wollondilly Shire Council's Community Outcomes team and is responsible for the development of a range of recovery initiatives alongside community groups and stakeholders. In addition to funding for the position, \$70,000 funding has also been allocated to support community recovery and resilience building activities.</li> <li>The CRO works closely alongside the Resilience NSW funded 'Recovery Support Service' Community Links Wellbeing to support individuals impacted by the Green Wattle Creek bushfire and address emerging recovery issues in the community.</li> <li>Wollondilly Shire Council advocated for an extension of this position due to the ongoing recovery work still being undertaken following the Green Wattle Creek bushfire and to support the community through future disasters. An extension was announced in April, 2021 and this</li> </ul>	Medium - Long Term 6 Months + July 2020 - July 2022		

National Bushfire Recovery Agency Position	Wollondilly Shire Council is hosting the National Bushfire Recovery Agency 'Recovery Support Officer' for Wollondilly Shire. Recovery Support Officers are local people help in the day to day support of individuals, providing advice and help on all the support available. RSOs connect with people, communities, primary producers and businesses affected by bushfires to ensure we understand their experience and can help on their road to recovery, including making sure they are aware of supports available to them.	Medium - Long Term 6 Months + November 2020 - December 2021			nation agement	Management of donated goo challenges to Wollondilly Shir as well as many other common organisations during the Blac Bushfires. For future disasters Wollondi Council will only accept cash the Mayor's Relief Fund or gi of donated goods. Wollondilly Shire Council will Givit for donations of physical assist residents to access do
	The RSO will work alongside Wollondilly Shire Council's Recovery team to develop and implement recovery and resilience building projects. The RSO position commenced in Wollondilly in November, 2021.				unteer /	Following the Green Wattle C Wollondilly Shire Council esta service/ volunteer register. Th a database of community me were willing to donate service
	Following the 2019-20 bushfires and local flooding in Picton Wollondilly Shire Council has identified the need to produce a shire- wide Wollondilly Hazards and Emergency Study (HAEMS).The need for this work has grown from the draft Wollondilly Local Strategic Planning Statement 2040 Action 18.12 from Planning Priority 18 'Living with Climate Impacts'. Priority 18 requires the preparation of a study in partnership with emergency service agencies that evaluates the threats and risk levels deriving from both natural and manmade hazards.				ervice gister	impacted communities. This successful initiative. Council framework to capture learnin 2019/ 20 bushfires and supposition skills registers for future disa
Hazard Management and Emergency Study		Medium - Long Term 6 Months + March 2021 - July 2021		Partr	nerships	Wollondilly Shire Council wor partnership with various eme recovery stakeholders. Wollondilly Shire Council will engage with a broad range o through working groups, inter network meetings and events remain open and receptive to
	This study is intended to inform current and future planning proposals, ensuring that all potential risks are assessed early and adequately through analysis of the cumulative effects of multiple hazards across the entire LGA.					partners for emergency, reco resilience related projects to can respond to community ne Wollondilly Shire Council's Co
Staff Training	Wollondilly Shire Council will be providing additional internal training to staff working with impacted residents and businesses. This will include topics such as: • Disaster impact/ recovery. • Trauma informed practice.	Long Term 12 Months + May 2021 - October, 2021			cies and cedures	Recovery Officer will be resear practice in disaster recovery be other councils who have been impacted by Natural Disasters support us to review our exist procedures to ensure we have a best practice approach.
Internal Review Meetings	<ul> <li>Recording asset/ property damage.</li> <li>Wollondilly Shire Council will hold internal working group meetings to review actions during the Green Wattle Creek bushfires and identify any potential areas requiring improvement.</li> </ul>	Medium- Long Term 12 Months + June 2020 - June 2021		Data	abases	Council will review the proceed management including the us databases to ensure that info is effectively shared between departments working with im- residents to reduce the need submit evidence on multiple of

ods posed many hire Council nunity based ack Summer dilly Shire h donations to gift cards in lieu Il partner with cal goods or to onated items.	Long Term 12 Months + January 2021 - June 2022	
Creek Bushfire stablished a This acted as sembers who ces to bushfire s was a very I will create a ngs from the port the set-up of aster events.	Long Term 12 Months +	
orks in ergency and Il continue to of stakeholders eragency and ts. Council will to potential overy and o ensure that we needs.	Long Term 12 Months + Ongoing	
Community earching best by meeting with en significantly rs. This will sting policies and ve implemented	Long Term 12 Months + March, 2021 - July 2021	
edures for data use of internal formation en council npacted d for residents to e occasions.	Long Term 12 Months + January 2021 - July 2022	

#### MONITORING AND EVALUATION

Monitoring and evaluation of Activate Wollondilly 2020: Long- Term Recovery and Resilience Plan will be based on strategies recommended in the Australian Institute of Disaster Resilience 'National Disaster Recovery Monitoring and Evaluation Database'. The following monitoring and evaluation strategies will be utilised:

	MONITORING	AND EVALUATIO	N
CATEGORY	OUTCOME TITLE	HOW IT WILL BE ACHIEVED	OUTCOME INDICATORS
Resilience and Sustainability	<ul> <li>Community members are aware of the risks of future disasters</li> <li>Government, private sector and civil society and organisations are engaged in plans for mitigation and management of the recovery</li> </ul>	<ul> <li>Bushfire Awareness/ preparedness courses.</li> <li>HotSpots courses.</li> <li>Workshops/ webinars around building and landscaping in high fire risk areas.</li> <li>Communities of practice.</li> </ul>	<ul> <li>Monitoring attendance at workshops, webinars and communities of practice.</li> <li>Surveys delivered at the time the course is completed and again 6 months after the workshop/ webinar to establish what changes participants have made to be more prepared for disasters or to reduce their risk and whether or not they feel more prepared for a disaster.</li> </ul>
Social Domain	<ul> <li>Community members are able to manage their own safety</li> <li>Community members are able to respond to their own needs and support the other members of the community</li> <li>Community members are aware of each other's potential needs from future disasters through formal and informal networks and plans (i.e. social connectedness)</li> <li>Community members have social networks to support each other</li> </ul>	<ul> <li>Bushfire Awareness/ preparedness courses.</li> <li>HotSpots courses.</li> <li>Workshops/ webinars around building and landscaping in high fire risk areas.</li> <li>Communities of practice.</li> <li>Development of a Community Recovery Hub toolkit.</li> <li>Asset Mapping and development of community profiles.</li> </ul>	<ul> <li>Monitoring attendance at workshops, webinars and communities of practice.</li> <li>Surveys delivered at the time the course/ webinar is completed and again 6 months after the workshop/ webinar to establish what changes participants have made to be more prepared for disasters or to reduce their risk.</li> <li>Surveys to establish perceptions of safety from disaster.</li> <li>Monitor community participation in asset mapping workshops.</li> <li>Monitoring attendance at communities of practice.</li> </ul>

	• Surveys to team leaders and LEMC members 6 months after development of asset maps to establish if and how they are being used and whether or not any changes need to be made.
	• Surveys delivered at the time the community of practice commences and again 6 months after the workshop/ webinar to establish what changes participants have made
	• Evaluation after the toolkit has been implemented including number of community members who volunteered, whether or not volunteers who participated in training volunteered at the community recovery hub, community forums held after the disaster to review the community recovery hub as was done after the Green Wattle Creek Bushfire.
<ul> <li>Professional development opportunities for youth and young people.</li> <li>Bushfire Awareness/ preparedness courses.</li> <li>HotSpots courses.</li> <li>Workshops/ webinars for businesses about disaster preparedness and risk mitigation.</li> </ul>	<ul> <li>Surveys distributed via the Chamber of Commerce and the Wollondilly Shire Council Tourism and Development Team mailing list to ascertain whether or not cafes and hospitality organisations feel as though they can attract skilled workers.</li> <li>Surveys undertaken at 3, 6 and 12 months to identify of meaningful employment has been achieved or if young people have continued further study to compliment the skills acquired through this project.</li> </ul>

• Businesses or notfor-profits can attract appropriately skilled

Businesses or not-for-

profits have business continuity plans and

dynamic organisational

resilience practices that address relevant risks

Businesses or not-

understand the risks and

threats of operating in

• The workforce has transferable skills

for-profits know and

workers.

and threats

the area

Economic Domain			<ul> <li>Surveys delivered at the time the community of practice commences and again 6 months after the workshop/ webinar to establish what changes participants have made to be more prepared for disasters or to reduce their risk.</li> <li>Surveys delivered to businesses after a disaster occurs to</li> </ul>	Built Domain	<ul> <li>Infrastructure is built in accordance with current knowledge and practices for mitigating disaster impact</li> <li>Infrastructure is built with regard to local disaster risks</li> </ul>		<ul> <li>Surveys delivered at the time the course is completed and again 6 months after the workshop/ webinar to establish what changes participants have made to be more prepared for disasters or to mitigate risks.</li> <li>Rebuilt properties have increased fire safe design.</li> </ul>
	<ul> <li>a disaster occurs to ascertain whether or not their business experienced disruption or loss.</li> <li>Youth un-employment figure for Wollondilly Shire will be monitored.</li> </ul>				<ul> <li>Policies and procedures are updated to reflect best practice approaches to disaster recovery.</li> <li>Monitoring community feedback including surveys and customer</li> </ul>		
Environmental Domain	<ul> <li>The community is aware of the risk of future disasters on biodiversity and ecosystem is minimised</li> <li>The natural environment operates to maintain healthy biodiversity and ecosystems</li> </ul>	<ul> <li>Workshops/ webinars around landscaping in high fire risk areas.</li> <li>Community grants project supporting regeneration of private land.</li> </ul>	<ul> <li>Applications submitted for grants demonstrate that purchases to be made will in fact support biodiversity and local ecosystems.</li> <li>Plants and landscaping materials being purchased/ planted are suitable to the local environment and the level of bushfire risk in the area.</li> <li>Surveys six months after the grants have been given to establish an approximate number of native plants re- planted and the number and types of native species that are in the grant funded area.</li> </ul>	Wollondilly Shire Council Continuous Improvement	<ul> <li>Policies and Procedures are updated to reflect best practice and learnings from previous disaster events.</li> <li>Staff members participate in training and professional development.</li> <li>Hazards and Emergency Management Study is completed and risk mitigation strategies are developed and implemented.</li> </ul>	<ul> <li>Policy and procedure reviews.</li> <li>Meetings with benchmark councils and organisations have taken place.</li> <li>Hazard and Emergency Management Study is Completed.</li> <li>Staff training.</li> </ul>	<ul> <li>portal/ complaints.</li> <li>Staff indicate that they have acquired new knowledge or skills by participating training and/ or will change the way perform recovery work.</li> <li>Internal review meetings are held.</li> <li>Feedback is sought from the Local Recovery and Resilience Committee.</li> <li>Feedback questionnaires to be delivered to staff participating in training.</li> <li>Monitoring monthly and quarterly CRO and NBRA reports to monitor the outcomes being achieved by staff.</li> </ul>
Built Domain	<ul> <li>Infrastructure is built in accordance with changing recovery needs</li> </ul>	<ul> <li>Workshops/ webinars around building and landscaping in high fire risk areas.</li> </ul>	<ul> <li>Monitoring attendance at workshops and webinars.</li> <li>Monitoring DA approvals for risk fire areas.</li> </ul>				<ul> <li>Monitoring attendance at events, interagency and networking events.</li> <li>Ensuring that projects are undertaken in partnership with external recovery stakeholders.</li> </ul>

Supporting our local Community Members









60 | WOLLONDILLY SHIRE COUNCIL

ACTIVATE WOLLONDILLY 2020 | 61

# Shire Council

## www.wollondilly.nsw.gov.au