

WOLLONDILLY SHIRE COUNCIL

PLANS OF MANAGEMENT FOR PARKS AT WARRAGAMBA AND SILVERDALE

PO Box 21 Picton NSW 2571
62-64 Menangle St Picton NSW 2571
DX: 26052 Picton Ph: 02 4677 1100 Fax: 02 4677 2339
Email: council@wollondilly.nsw.gov.au
Water Wilderness Way of Life www.wollondilly.nsw.gov.au

TABLE OF CONTENTS

	AN OF MANAGEMENT FOR PARKS AT WARRAGAMBA D SILVERDALE	. 4
	RT 1 INTRODUCTION	
	AL GOVERNMENT ACT 1993	
	ER CONSIDERATIONS	
	POSED FUTURE MANAGEMENT OF THE LAND	
PAF	RT 2 – PROPERTY DETAILS	
1.	LAND SUBJECT TO THIS PLAN	6
•	WARRAGAMBA	
	WALKWAY - THIRTEENTH STREET	6
	DRAINAGE RESERVE - THIRTEENTH STREET	
	SIXTH STREET PARK	
	NINTH STREET PARK	
	WALKWAY – SECOND STREET TO WEIR ROAD	
	THIRD STREET PARK	
	DRAINAGE RESERVE - THIRTEENTH STREET	
	KIPARA CRESCENT RESERVE	
	WALKWAY – FIRST STREET TO WEIR ROAD	_
	DRAINAGE RESERVES NINETEENTH STREET	
	RESIDENTIAL LAND NINETEENTH STREETCIVIC PARK	
	MEMORIAL PARK	
	FIFTH STREET PARK	
	SILVERDALE	
_	WARRADALE ROAD WALKWAY/DRAINAGE RESERVE	
	EUGENIE BYRNE PARK	
	TAYLORS ROAD RESERVE	
	MCKAY DRIVE LAND	
	TAYLORS ROAD PARK	
	DUNBAR/BARROW STREET RESERVE	
2.	LAND STATUS AND OWNERSHIP	
3.	LAND CLASSIFICATION	
4.	CURRENT MANAGEMENT REGIME	
5.	CONDITION OF THE LAND AND STRUCTURES ON ADOPTION OF	•
_	PLAN	15
	DRAINAGE RESERVES THIRTEENTH STREET	
	SIXTH STREET PARK	
	NINTH STREET PARK	
	WALKWAY - SECOND STREET TO WEIR ROAD	.15
	THIRD STREET PARK	.15
	THIRTEENTH STREET DRAINAGE RESERVE/WALKWAY	.15
	KIPARA CRESCENT RESERVE	.16
	WALKWAY - FIRST STREET TO WEIR ROAD	.16
	DRAINAGE RESERVES NINETEENTH STREET	
	RESIDENTIAL LAND, NINETEENTH STREET	
	CIVIC PARK	
	MEMORIAL PARK	
	FIFTH STREET PARK	.17

•	SILVERDALE	19
	WARRADALE ROAD WALKWAY/DRAINAGE RESERVE	19
	EUGENIE BYRNE PARK	19
	TAYLORS ROAD RESERVE	19
	MCKAY DRIVE LAND	
	TAYLORS ROAD PARK/PLAYGROUND	20
	DUNBAR/BARROW STREETS RESERVE	20
6.	LAYOUT OF EXISTING FACILITIES	20
7.	USE OF THE LAND AND STRUCTURES AT THE TIME OF ADOPTION	NC
OF T	ГНЕ PLAN	
PAI	RT 3 – MANAGEMENT ISSUES	. 21
1.	COUNCIL'S STATEMENT OF PURPOSE	21
2.	WOLLONDILLY VISION 2025	
3.	RECREATION DEMAND AND OPPORTUNITIES	
J.	Demand for Informal Use of Parks	
	Demand for Access to Water (Visual and Physical)	∠ı
	Demand for Interaction with Nature	
	Connections and Travel on Trails and Routes	
4.	OTHER EXPRESSED DEMANDS AND OPPORTUNITIES	
т.	Targeting Youth	
	Targeting People with a Disability	
	Targeting People from Non English Speaking Backgrounds	
	Cultural and Civic Spaces	22
	Demand for Sports Facilities	
5.	SUCCESS FACTORS	
_	RT 4 – MANAGEMENT OBJECTIVES	
	LAND "CATEGORISATION"	
1.		
2.	MANAGEMENT OBJECTIVES 1. CORE OBJECTIVES FOR THE MANAGEMENT OF COMMUNITY LAN	
		D 23
	Park 23 2. COUNCIL'S OTHER OBJECTIVES	22
2		
3.	THREATENED SPECIES LAW	
4.	FUTURE USE OF THE LAND	
5.	FUTURE USE AND DEVELOPMENT OF THE LAND	
	Schedule of Permitted Uses and Permitted Development	
	Management Strategies and Performance Measures	
	3. Master Plans	
^	4. Development Plan	
6.	LEASES LICENCES AND OTHER ESTATES	
	1. Authorisation	
7	2. Tendering for Leases Licences and Other Estates	
7.	APPROVALS FOR WORKS ON THE LAND	
	Wollondilly Local Environment Plan 1991 Activities Requiring Council Appropriat (Continue Co. Bort B. Legal)	25
	2. Activities Requiring Council Approval (Section 68, Part D, Local	0.5
	Government Act 1993)	
	Advertising and Signage A Prohibited Activities.	
	4. Prohibited Activities	
	Appendix 1A - Existing Layout Plan - Sixth Street Park, Warragamba	
	Appendix 1B - Existing Layout Plan - Ninth Street Park, Warragamba	
	Appendix 1C - Existing Layout Plan - Third Street Park, Warragamba Appendix 1D - Existing Layout Plan - Kipara Crescent, Warragamba	
	ADDEDDIX III - EXISTOO LAVOUL PIAD - KIDATA UTECCENT WATTADAMDA	<()
	Appendix 1E - Existing Layout Plan - Civic Park, Warragamba	

Appendix 1F- Existing Layout Plan - Memorial Park, Warragamba	32
	33
	34
Appendix 1 I - Mckay Drive land and Taylors Road Reserve, Silverdale	35
Appendix 1J - Taylors Road Park and Dunbar Street Reserve, Silverdale	36
Appendix 1K - Warradale Road Walkway/Drainage Reserve, Silverdale	37
Appendix 2 - Permitted Uses and Development	38
Appendix 3	39
Appendix 4A - Indicative Landscape Master Plan - Sixth Street Park,	
Warragamba	46
Appendix 4B - Indicative Landscape Master Plan - Ninth Street Park,	
Warragamba	47
Appendix 4C - Indicative Landscape Master Plan - Third Street Park,	
Warragamba	48
Appendix 4D - Indicative Landscape Master Plan - Kipara Crescent Reserve	€,
Warragamba	49
Appendix 4E - Indicative Landscape Master Plan - Civic Park, Warragamba	50
Appendix 4F - Indicative Landscape Master Plan - Memorial Park,	
Warragamba	51
Appendix 4G - Indicative Master Landscape Plan - Fifth Street Park,	
Warragamba	52
Appendix 4H - Indicative Master Landscape Plan - Eugenie Byrne Park,	
Silverdale	53
Appendix 4I - Indicative Master Landscape Plan - McKay Drive Land and	
Taylors Road Reserve, Silverdale	54
Appendix 4J - Indicative Master Landscape Plan- Dunbar Street Reserve an	
Taylors Road Park, Silverdale	55
Appendix 4K - Indicative Master Landscape Plan - Warradale Road	
walkway/Drainage Reserve, Silverdale	56
Appendix 5 - Parks at Warragamba and Silverdale	57

PLAN OF MANAGEMENT FOR PARKS IN WARRAGAMBA AND SILVERDALE

This plan was prepared to meet the core objectives for the management of community land pursuant to Section 36 of the Local Government Act 1993.

The Council adopted the draft plan at its meeting on 18 October 2004. Following exhibition of the draft plan, Council adopted the plan at its meeting on 19 December 2005. This plan is operative from 19 December 2005.

PART 1 INTRODUCTION

Local Government Act 1993

Council is required in terms of Section 36 of the Local Government Act 1993 to prepare plans of management for its community lands.

Please refer to the Schedule attached to this set of plans for information relating to the preparation of plans of management.

Other Considerations

In preparing these plans, Council has endeavoured to ensure compatibility with a range of other plans and policies previously adopted by the Council, including:

- The State of Wollondilly Report incorporating Council's Social Plan.
- Wollondilly Vision 2025 Visions for the separate communities and the Shire as a whole.
- Local Environmental Plan 1991.
- Stormwater Management Plans (Upper Georges River, Upper Nepean River and Wollondilly District).
- Stonequarry Creek Floodplain Management Plan.
- Strategic Management of Council's Assets Policy.

Should any specific item provided for in a community land plan of management be incompatible with existing plans or policies, then the provisions of those previously adopted plans and policies shall generally have precedence.

Please refer to the attached Schedule for information relating to the Wollondilly Vision 2025.

Proposed Future Management of the Land

The plan outlines strategies for the ongoing management of the land detailing Council's expectations in relation to matters such as general condition and suability, suitability for all people regardless of physical ability, health and safety concerns, environmental concerns and cost effectiveness.

Council will continue to seek ways and means of improving its management of these lands for the benefit of the public at large. It proposes to develop a comprehensive asset management program and to continue to develop its asset maintenance program to achieve a high level of service at an affordable and sustainable cost.

Council's focus in these plans is to:

- Improve accessibility for people of all ages and levels of ability.
- Upgrade and improve existing facilities rather than build new facilities.
- Improve the standard of amenities provided.
- Improve the level of service provided.
- Address health and safety issues.
- Address environmental issues.
- Provide cost effective services.

PART 2 - PROPERTY DETAILS

1. LAND SUBJECT TO THIS PLAN

This plan provides for the land described below:

WARRAGAMBA

WALKWAY - THIRTEENTH STREET

Description: Lot 479 DP 210652 (149 m²⁾

Zoning Residential 2(a)

Location: From Twelfth Street through to Thirteenth Street, Warragamba, as

shown in Figure 1 below:

DRAINAGE RESERVE - THIRTEENTH STREET

Description: Lot 13 DP 244149 (160 m²)

Zoning Residential 2(a)

Location: Thirteenth Street as shown in Figure 1 below:

SIXTH STREET PARK

Description: Lot 169 DP 210650 (2443 m²)

Zoning: 6(a) Open Space

Location: Bounded by Second, Third and Sixth Streets, Warragamba as shown

in Figure 1 below:

NINTH STREET PARK

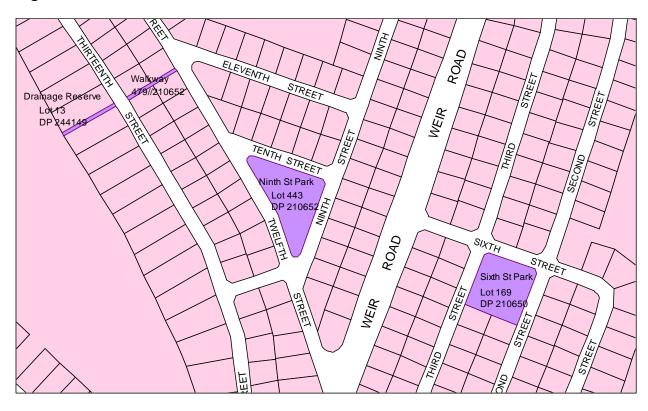
Description: Lot 443 DP 210652 (2784 m²)

Zoning: 6(a) Open Space

Location: Bounded by Ninth, Tenth and Twelfth Streets, Warragamba, as shown

in Figure 1 below:

Figure 1



WALKWAY - SECOND STREET TO WEIR ROAD

Description: Lots 356 and 357 DP 219651 (299.3 m² combined)

Zoning: Residential 2(a)

Location: From Second Street through to Weir Road, Warragamba, as shown

in Figure 2 below:

THIRD STREET PARK

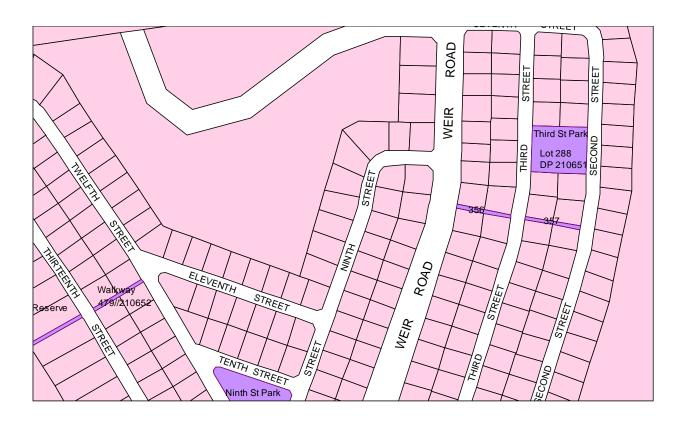
Description: Lot 288 DP 210651 (1954 m²)

Zoning: 6(a) Open Space

Location: Between Second and Third Streets, Warragamba, as shown in Figure

2 below:

Figure 2



DRAINAGE RESERVE - THIRTEENTH STREET

Description: Lot 1 DP 244149 (154.5 m²)

Zoning; Residential 2(a)

Location: Thirteenth Street as shown in Figure 3 below:

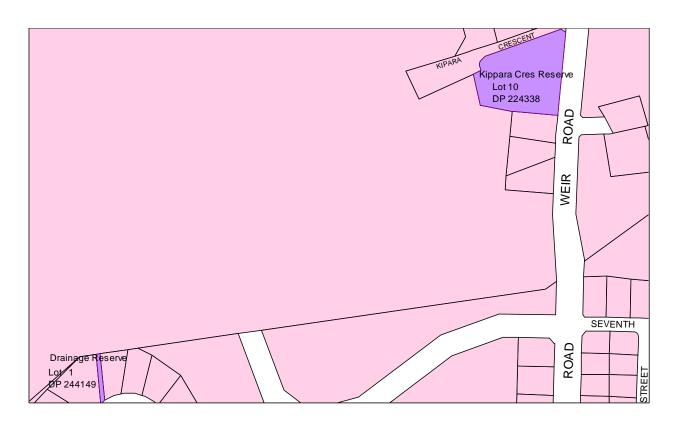
KIPARA CRESCENT RESERVE

Description: Lot 10 DP 224338 (4283 m²) Zoning: Zone 6(a) Open Space

Location: Corner Weir Road and Kipara Crescent, Warragamba, as shown in

Figure 3 below:

Figure 3



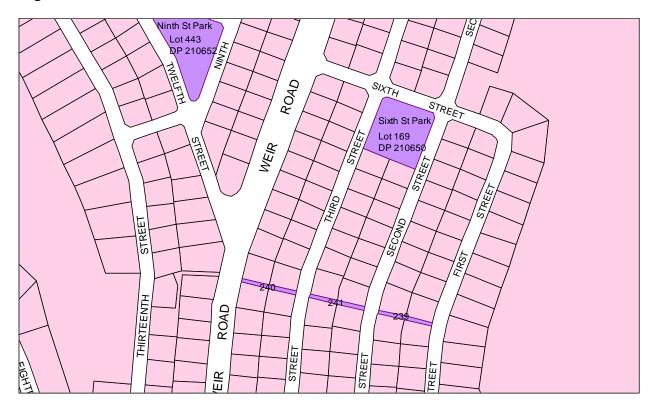
WALKWAY - FIRST STREET TO WEIR ROAD

Description: Lots 239, 240 and 241 DP 210650 (462.3 m2 combined)

Zoning: Residential 2(a)

Location: Second Street, Warragamba, as shown in Figure 4 below:

Figure 4



DRAINAGE RESERVES NINETEENTH STREET

Description: Lot 26 DP 210648 (188 m2) and Lot 54 DP 210648 (70.82 m2)

Zoning; Residential 2(a)

Location: Nineteenth Street as shown in Figure 5 below:

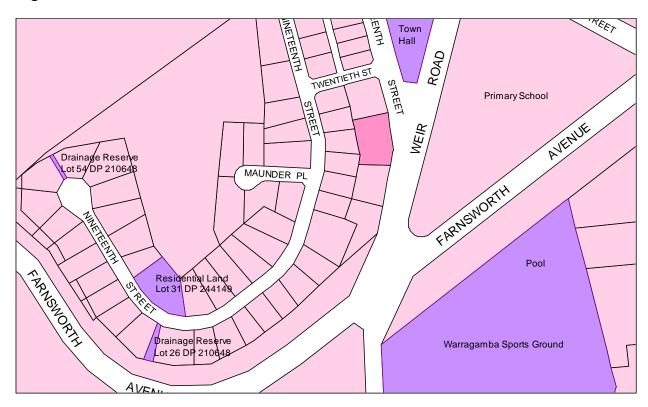
RESIDENTIAL LAND NINETEENTH STREET

Description: Lot 31 DP 244149 (1334 m2)

Zoning: Residential 2(a)

Location: Nineteenth Street as shown in Figure 5 below:

Figure 5



CIVIC PARK

Description: Lot 74 DP 210649 (3207 m²)

Zoning: 6(a) Open Space

Location: Corner of Weir Road and Fourteenth Street, as shown in Figure 6

below:

MEMORIAL PARK

Description: Lot 75 DP 210649 (3126 m²)

Zoning: 6(a) Open Space

Location: Fourteenth Street as shown in Figure 6 below:

FIFTH STREET PARK

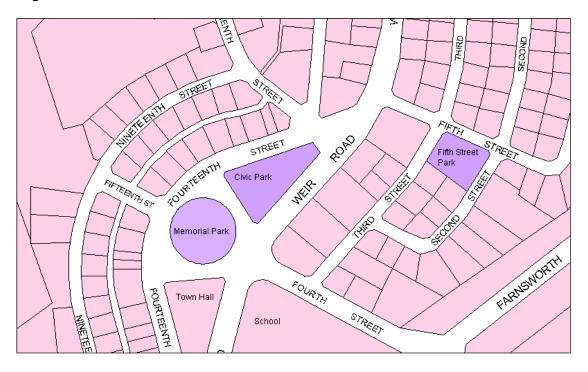
Description: Lot 85 DP 210649 (1883m²)

Zoning: 6(a) Open Space

Location: Bounded by Third, Fifth and Second Streets, Warragamba, as shown

in Figure 6 below:

Figure 6



SILVERDALE

WARRADALE ROAD WALKWAY/DRAINAGE RESERVE

Description: Lot 114 DP 251788 () Zoning: 6(a) Open Space

Location: Warradale Road, Silverdale, as shown in Figure 7 below:

EUGENIE BYRNE PARK

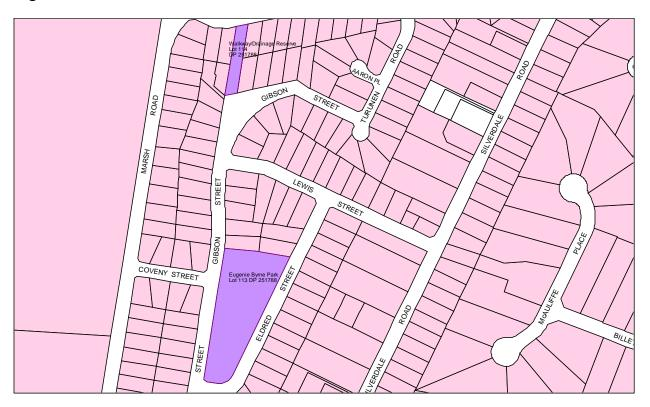
Description: Lot 113 DP 251488 (1.215 hectares)

Zoning: 6(a) Open Space

Location: Corner of Eldred Street and Gibson Street, Silverdale, as shown in

Figure 7 below:

Figure 7



TAYLORS ROAD RESERVE

Description: Lot 48 DP 261770 (6644 m²)

Zoning: 6(a) Open Space

Location: Corner of Taylors Road and McKay Drive, Silverdale, as shown in

Figure 8 below:

MCKAY DRIVE LAND

Description: Lot 105 DP 261770 (2101 m²)

Zoning: 6(a) Open Space

Location: McKay Drive, Silverdale, as shown in Figure 8 below:

TAYLORS ROAD PARK

Description: Lot 46 DP 261451 (2961 m²)

Zoning: 6(a) Open Space

Location: Corner of Taylors Road and Dunbar Street, Silverdale, as shown in

Figure 8 below:

DUNBAR/BARROW STREET RESERVE

Description: Lot 5 DP 261451 (3279 m²)

Zoning: 6(a) Open Space

Location: Corner of Dunbar Street and Barrow Place, Silverdale, as shown in

Figure 8 below:

Figure 8



2. LAND STATUS AND OWNERSHIP

All the parcels of land covered by this plan are freehold Council owned land.

3. LAND CLASSIFICATION

The land is classified as "community land" in terms of Section 27 and clause 6 of Schedule 7 of the Local Government Act 1993.

4. CURRENT MANAGEMENT REGIME

Council currently manages the land and facilities.

5. CONDITION OF THE LAND AND STRUCTURES ON ADOPTION OF THE PLAN

DRAINAGE RESERVES THIRTEENTH STREET

Lot 1 DP 244149 is a grassed strip sloping down from Thirteenth Street providing vehicle entrance for Sydney Water to the water catchment area beyond. The land also provides pedestrian access for bushwalkers.

Lot 13 DP 244149 provides pedestrian access to Water Catchment land (deep gully).

SIXTH STREET PARK

Grassed open space with a few trees and two light standards. The land slopes noticeably down towards Sixth Street. There were no structures and the land appeared to be little used. The grass was very dry reflecting drought conditions and water restrictions. The park was maintained in a clean and tidy condition.

NINTH STREET PARK

Triangular shaped park with only fair grass cover, some trees, a few shrubs that needed to be trimmed, a Council sign and three light standards. When viewed, there was long grass that needed mowing. There were no facilities on the land. The park looked unkempt with bare patches indicating that the Ninth Street boundary area is used for car parking.

WALKWAY - SECOND STREET TO WEIR ROAD

Grass cover is generally good as pedestrian traffic is generally confined to the concrete pathways provided.

THIRD STREET PARK

Gently sloping grassed open space with a few trees and two light standards. At time of review one light was missing. There were no structures and the land appeared to be little used. The grass was very dry reflecting drought conditions and water restrictions. The park is bisected by a water main (1 metre deep). There is also a 1 metre wide easement for drainage near the southern boundary. The park was maintained in a clean and tidy condition.

THIRTEENTH STREET DRAINAGE RESERVE/WALKWAY

Land provides access from Thirteenth Street to Sydney Water Corporation land. There is no infrastructure on the land.

KIPARA CRESCENT RESERVE

This is a medium sized (almost one acre) area off the northern end of Weir Street close to the Scout Camp. This reserve is considerably less developed than other parks in Warragamba. It has some mature trees and a few shrubs, a Council sign, two light standards and one park bench. Part of a former tennis court enclosure remains on the land indicating the drop in level to the former court. There was also a rock retaining wall and several mature trees and shrubs (mainly exotics). The park is surrounded by modern homes constructed since a recent bushfire destroyed several properties in the area. The access to Kipara Crescent is not formed within its legal boundary due to the difference in level between Kipara Crescent and Weir Road. The road encroaches on the park. Furthermore, a vehicular track has been formed within the park around the north and western boundaries of the land.

WALKWAY - FIRST STREET TO WEIR ROAD

Grass cover is generally good as pedestrian traffic is generally confined to the concrete pathways provided.

DRAINAGE RESERVES NINETEENTH STREET

These reserves provide access for public drains. They are generally kept in a reasonably tidy condition but not maintained as public use areas.

RESIDENTIAL LAND, NINETEENTH STREET

This is an attractive, grassed allotment bisected by a watercourse and over which there is a 3m wide easement to drain water and a foul sewer drain. There are a number of mature trees (generally exotic varieties) on the land.

CIVIC PARK

The park is developed with a range of playground equipment (double A-frame swing with soft fall matting and a combined playground unit with woodchip soft fall). It also has seating, two picnic shelters and an electric barbecue. These facilities were in a good condition.

The land appeared very dry and had a "tired" appearance despite being generally tidy and well mown. The site has a number of mature trees for shade and there is a reasonably large (300m2) area of grass which was in a generally poor condition indicative of a lack of water (due to drought conditions and water restrictions) and of a need to undertake remedial work (such as topdressing and fertilizing) to keep the grass in an "A" grade condition.

Part of the land fronting Fourteenth Street has been developed for car parking and footpath. The land has been built up on this side with a rock retaining wall. Access to the Park is via steps from the footpath or via ramps from other points.

Electricity lines on the site have been undergrounded in a galvanised pipe. Power is delivered to the site overhead to a stay pole in the south west corner. There are four light standards.

A telephone cable and pit are installed within the land at the western end.

The water line runs through the Weir Road side of the property from the main that bisects the Town Hall land at Thirteenth Street. Water is designed to be delivered to three taps for manual irrigation but there was no obvious sign of the taps on the land so that there was no water available to park users.

The pathways through the land were unsealed.

The park is surrounded by a chain wire fence which is adequate but has a very temporary appearance.

MEMORIAL PARK

This centrally located circular shaped park is a focal point in the town centre with the War and Warragamba Dam Memorial monument set in a concrete surround and very small feature rock garden with a flag pole. The greater part of the park comprises grass which is in a generally poor condition indicative of a lack of water (due to drought conditions and water restrictions) and a need to undertake remedial work (such as topdressing and fertilizing) to keep the grass in an "A" grade condition, along with a number of established trees which were showing signs of stress.

The land has been built up from the kerb with a grassed footpath and bank. Access to the Park is via three sets of steps. There were no paths across the land.

Electricity lines on the site have been undergrounded in a galvanised pipe. Power is delivered to the site underground from the Town Hall land. There are two light standards on the land and a floodlight to illuminate the memorial area.

The water connection is near the Fourteenth Street entrance. There is just one tap in the centre for manual irrigation.

The park was generally clean and tidy, but appeared "tired" and in need of refurbishment.

FIFTH STREET PARK

This is a level block of land with established "A" grade grass cover which is well maintained. There are a few mature trees on the land but no shrubs or other garden plants. The park has a number of park lights but no other infrastructure.

The land is bounded on three sides by residential properties; a church hall is on the fourth side. A range of community facilities including a pre-school are in the vicinity so this park could be better utilised if upgraded.

It is surrounded by sealed but narrow streets. It is fenced only on its southern boundary adjoining residential properties.

A public sewer main bisects the property. The site is serviced by the town water supply and can be connected to the reticulated sewerage system (not yet connected as there are no toilet facilities on site).

SILVERDALE

WARRADALE ROAD WALKWAY/DRAINAGE RESERVE

This is an attractive walkway linking Gibson Street to Warradale Road and Warragamba. The meandering path is of concrete with 3 light standards and a seat. It adjoins a grassed and mown drainage swale landscaped with trees and some shrubs.

The adjoining fences had in places been defaced with graffiti, which detracted from its appearance.

The Sydney Water Corporation has installed a sewerage pumping station within the land.

EUGENIE BYRNE PARK

This park is located in a developed residential area. The park is quite large (1.125 hectares) with grass and a number of large mature trees which add considerably to the amenities of the neighbourhood. The grass was in only a reasonable condition but may have been affected by the prolonged period of drought through the summers of 2002 and 2003 and water restrictions imposed.

The only play equipment on site were two small sprung units suitable for very small children. These units have faded and look tired although they are still functional. When the park was inspected this equipment had been defaced with obscene graffiti. The park lacks other amenities such as seating, shelters or picnic furniture. It has five light standards and some refuse receptacles.

TAYLORS ROAD RESERVE

This large park (over one and a half acres) block of land serves as open space and informal sportsground for the local community. The "A grade" grass was in generally good condition, possibly reflecting a lack of use. There are few trees and no public facilities. There is a concrete cricket wicket in the centre.

The park was not fenced but was surrounded by wooden bollards to keep unauthorised vehicular traffic off the land.

MCKAY DRIVE LAND

This half acre parcel is situated opposite the Taylors Road Reserve. It currently serves only as a public open space. The land slopes to a relatively flat area which is grassed and mown. It has a one large mature gum tree towards the front and some smaller trees. There were no recreational facilities on the land. There are stormwater mains installed within the land limiting future development.

The land appeared tidy.

TAYLORS ROAD PARK/PLAYGROUND

This is a large (2961 m2) block directly opposite the Dunbar/Barrow Streets Park. Playground equipment included a double "A" frame swing over rubber matting softfall and a combined playground item and a large sprung "animal" play item on a woodchip soft fall. The land is gently sloping with "A" grade grass and a number of large mature trees on the site.

A concrete path meanders through the site. There was one light standard, two seats and a tap. The site was well fenced.

DUNBAR/BARROW STREETS RESERVE

This land comprises a large (almost 1 acre) flat grassed area with three light standards. The grass appears to be in good condition reflecting little active public use. There were a number of medium sized native trees which appeared to be in good condition.

There were two park benches for seating but no other facilities.

This park provides a most attractive outlook for nearby residential properties adding considerably to the landscape amenities of the neighbourhood.

6. LAYOUT OF EXISTING FACILITIES

Attached as **Appendices 1A-K** are plans showing the layout of the facilities at the time of adoption of the plan. Plans are not attached for other drainage or walkway reserves where the only infrastructure is a sealed pathway.

- 1A Sixth Street Park
- 1B Ninth Street Park
- 1C Third Street Park
- 1D Kipara Crescent Reserve
- 1E Civic Park
- 1F Memorial Park
- 1G Fifth Street Park
- 1H Eugenie Byrne Park
- 11 McKay Drive land and Taylors Road Reserve
- 1J Taylors Road Playground and Dunbar Street Reserve
- 1K Warradale Road Drainage Reserve/Walkway

7. USE OF THE LAND AND STRUCTURES AT THE TIME OF ADOPTION OF THE PLAN

With the exception of the drainage reserves, the lands in this plan are used primarily for open space and passive recreation.

Civic Park and the Taylors Road Park/Playground and to a lesser extent Eugenie Byrne Park are used as children's playgrounds.

Memorial Park is used for Anzac Day and other memorial services.

PART 3 - MANAGEMENT ISSUES

1. COUNCIL'S STATEMENT OF PURPOSE

To create opportunities in partnership with the community. To enhance the quality of life and the environment, by managing growth and providing services and facilities of the highest quality.

2 **WOLLONDILLY VISION 2025**

Derived from community workshops held in February and March 2003 Council adopted "A Vision for Wollondilly 2025" incorporating nine separate visions covering all aspects of the Shire's future having regard to the lifestyle needs of the residents through to the uniqueness of the rural countryside and the various towns and villages.

The Vision provides Council with a framework to develop new strategies and policies and to guide the organisation so that it can effectively play its vital role in the delivery of the Vision.

Visions 1 and 7 are particularly relevant for the management of community lands and Crown Reserves under the care and control of the Council.

Please refer to the attached Schedule for details of the Visions and Vision Strategies that particularly affect Council managed land.

3. RECREATION DEMAND AND OPPORTUNITIES

A preliminary pre-publication Summary Report on the Western Sydney Regional Recreation Demand and Opportunities Study has identified, among other things, that the following issues affect the acquisition and/or development of future recreational assets.

Demand for Informal Use of Parks

Note: Refer to Key Vision Strategy 7.1

Demand for Access to Water (Visual and Physical)

Note: Refer to Key Vision Strategy 7.8

Demand for Interaction with Nature Note: Refer to Key Vision Strategy 7.2

Connections and Travel on Trails and Routes

Note: Refer to Key Vision Strategies 7.4 and 7.7.

4. OTHER EXPRESSED DEMANDS AND OPPORTUNITIES

Targeting Youth

Note: Refer to Key Vision Strategy 7.5

Targeting People with a Disability

Note: Refer to Key Vision Strategy 7.1

Targeting People from Non English Speaking Backgrounds

Note: Refer to Key Vision Strategy 7.1

Cultural and Civic Spaces

Note: Refer to Key Vision Strategy 7.5

Demand for Sports Facilities

"Existing facilities should where necessary be upgraded and demand managed through greater use of mid week competitions and multi purpose use of grounds between seasons and sports types."

Note: Refer to Key Vision Strategy 7.5

5. SUCCESS FACTORS

Council has identified a number of factors, which contribute towards the success of public places. The first four key qualities affect particularly the users of the place; the fifth factor, value for money, affects both users and providers.

- Access and Linkages
- · Comfort and Image
- Uses and Activities
- Sociability
- Value for Money

Please refer to the attached Schedule for further information about the key success factors identified.

PART 4 - MANAGEMENT OBJECTIVES

1. LAND "CATEGORISATION"

Council is required to categorise the land according to its use type and to manage it so as to achieve the core objectives for the land categories.

The Act provides guidelines for choosing the category or categories to be applied. A parcel may be categorised as one or more separate categories according to its use and the characteristics of the land.

Please refer to the attached Schedule for the guidelines for categorisation of community land according to its proposed use and land characteristics.

Note: One parcel can be categorised as to its parts provided the parts are clearly identified (not necessarily surveyed).

The Council proposes to categorise the land in this plan as "park".

2. MANAGEMENT OBJECTIVES

1. CORE OBJECTIVES FOR THE MANAGEMENT OF COMMUNITY LAND

The Local Government Act prescribes "core objectives" for managing community land according to its category. These core objectives help councils to focus on the essential aspects of each area of land and to determine key performance targets.

Council proposes to manage the various parts of the land according to the Local Government Act core objectives and Council's other objectives.

Park

The core objectives for management of community land categorised as a park are:

- (a) to encourage, promote and facilitate recreational, cultural, social, educational pastimes and activities, filming, business, and tourism events; and
- (b) to provide for passive recreational activities or pastimes and for the casual playing of games, and use of its facilities; and
- (c) to improve the land in such a way as to promote and facilitate its use to achieve the other core objectives for its management.

2. COUNCIL'S OTHER OBJECTIVES

- 1. Public Safety and Risk Management
- 2. Bushfire Hazard Management
- 3. Traffic Management
- 4. Economically sustainable development
- 5. Community development building social capital

3. THREATENED SPECIES LAW

These lands are not affected by the Threatened Species Conservation Act 1995.

4. FUTURE USE OF THE LAND

The Council proposes to maintain these lands public open space providing opportunities for passive recreation, with minor upgrading to improve public access and increase the public's use and enjoyment of the land.

5. FUTURE USE AND DEVELOPMENT OF THE LAND

1. Schedule of Permitted Uses and Permitted Development

Attached as **Appendix 2** is a schedule in terms of Section 36(3A)(b) specifying the purposes for which the land and any existing buildings or improvements will be permitted to be used, the purposes for which any further development of the land will be permitted whether under lease or licence or otherwise and the scale and intensity of any such permitted use or intensity.

2. Management Strategies and Performance Measures

Council has prepared strategies to enable it to effectively manage this land, and has established some means of measuring its performance. The strategy plan is attached as **Appendix 3**.

3. Master Plans

Attached as **Appendices 4A K-** are indicative master plans for the following reserves:

- 4A Sixth Street Park
- 4B Ninth Street Park Park
- 4C Third Street Park
- 4D Kipara Crescent Reserve
- 4E Civic Park
- 4F Memorial Park
- 4G Fifth Street Park
- 4H Eugenie Byrne Park
- 4I McKay Drive land and Taylors Road Reserve
- 4J Taylors Road Park and Dunbar Street Reserve
- 4K Warradale Road Walkway/Drainage Reserve

Detailed design work has yet to be undertaken; this may result in some adjustments to the final layout plans but will not be considered as grounds for amending or reviewing this plan.

4. Development Plan

Attached as **Appendix 5** is a proposed development plan, which outlines proposed future development. As all future capital expenditure must be able to be justified in terms of the Strategic Management of Council's Assets Policy and is subject detailed

design and to the availability of funding, Council is unable to provide more than an indicative time frame or a "rough order" estimate of costs for these proposed future works.

6. LEASES LICENCES AND OTHER ESTATES

1. Authorisation

This Plan expressly authorises the leasing, licensing or granting of any other estate over the land subject to the provisions of sections 45 and 46 of the Local Government Act 1993. Applications for lease licence or grant of an estate will be considered by Council on their merit.

Any lease, license or other estate would however need to be for the purpose of meeting the management objectives for the land as "park" land.

2. Tendering for Leases Licences and Other Estates

A lease or licence for a term exceeding 5 years may be granted only by tender in accordance with Division 1 of Part 3 of the Act unless it is granted to a non-profit organisation. The Council may however apply a tender process in respect of the grant of any particular licence or estate over the land.

7. APPROVALS FOR WORKS ON THE LAND

1. Wollondilly Local Environment Plan 1991

Any development on the land must be in accordance with the objectives and permitted works applying to its zoning.

2. Activities Requiring Council Approval (Section 68, Part D, Local Government Act 1993)

This plan provides that the following activities on the land will be permitted only with the prior approval of the Council in writing:

- Engage in a trade or business.
- Direct or procure a theatrical, musical or other entertainment for the public.
- Construct a temporary enclosure for the purpose of entertainment.
- For fee or reward, play a musical instrument or sing.
- Set up, operate or use a loudspeaker or sound amplifying device.
- Deliver a public address or hold a religious service or public meeting.

Note: the erection of an advertising sign is considered to be engaging in a trade or business.

3. Advertising and Signage

The erection or display of advertising and signage within New South Wales is subject to State Environmental Policy No 64 – Advertising and Signage.

(1) This Policy applies to all signage:

- (a) that, under another environmental planning instrument that applies to the signage, can be displayed with or without development consent; and
- (b) is visible from any public place or public reserve, except as provided by this Policy.

Note:

Public place and public reserve are defined in section 4 (1) of the Act to have the same meanings as in the Local Government Act 1993.

(2) This Policy does not apply to signage that, or the display of which, is exempt development under an environmental planning instrument that applies to it.

4. Prohibited Activities

This plan prohibits the following activities on the land:

- Camping (with or without a tent, caravan or vehicle), unless authorised by Council.
- Driving of vehicles unless within a designated traffic areas (except reserves maintenance or emergency services vehicles), unless authorised by Council.
- Lighting of fires unless in a purpose built barbecue facility or approved fireplace provided on site specifically for the purpose.
- Cutting down or removal of any tree, shrub or other plant material by other than an authorised person.
- Dogs are not generally permitted off leash except in off leash areas (if provided) or at such times as Council may specify by notice erected on the land. Dogs will generally be permitted on leash where the person in control of the dog has a means of removing that dog's faeces and safely disposing of them in an approved container.
- Dogs are not permitted in or around children's' play areas (whether on or off a leash).
- Flying model aircraft.
- Any activity that interferes with the public's use and enjoyment of the premises (including littering, breaking glass, writing graffiti on structures or intentionally damaging the grounds or structures).
- The sale or consumption of alcohol or soft drink in glass bottles.
- Any other activity identified in the Ordinance sign erected on the land.

Appendix 1A - Existing Layout Plan - Sixth Street Park, Warragamba

Appendix 1B - Existing Layout Plan - Ninth Street Park, Warragamba

Appendix 1C - Existing Layout Plan - Third Street Park, Warragamba

Appendix 1D - Existing Layout Plan - Kipara Crescent, Warragamba

Appendix 1E - Existing Layout Plan - Civic Park, Warragamba

Appendix 1F- Existing Layout Plan - Memorial Park, Warragamba

Appendix 1G - Fifth Street Park, Warragamba

Appendix H - Eugenie Byrne Park, Silverdale

Appendix 1 I - Mckay Drive land and Taylors Road Reserve, Silverdale

Appendix 1J - Taylors Road Park and Dunbar Street Reserve, Silverdale

Appendix 1K - Warradale Road Walkway/Drainage Reserve, Silverdale

Appendix 2 - Permitted Uses and Development (subject to development consent if required)

Purposes for which the land and any existing buildings or improvements will be permitted to be used.(Sec 36(3A)(b)(I)	Purposes for which any further development of the land will be permitted whether under lease or licence or otherwise.(Sec 36 (3A)(b)(ii)	The scale and intensity of any such permitted use or development. (Sec 36(3A)(b)(iii)
 Passive recreational activities Community open space Picnics including group picnics or social 	Public facilities and amenities as required from time to time, to meet the needs of the community.	As required and in keeping with the scale of the parks.
 gatherings Weddings Filming Fairs and markets (subject to development) 	Picnic shelters & other park furniture, amenity lighting, fencing/ bollards, barbecues etc	Low impact and not so large as to impact adversely on open space values.
consent) Shared pathways Children's Playgrounds	New toilet facilities and upgrade of existing toilet facilities	As considered appropriate for park use, and to include disabled facilities and access.
Public toiletsRest areas	Installation of infrastructural services including sewerage or septic tanks	As required, provided no major adverse impact on use of the land as a park.
Information signsAmenity landscaping	Shared pathways and associated amenities.Signage, including new information signs	Low impact, accessible facilities.Standard Council signs or approved heritage
		type signs.
	Children's playgroundsRecreational facilities to encourage increased	 Complete playgrounds or Individual play items. As required in keeping with the scale of the
	use and enjoyment of the parks.	parks. • As required and in keeping with the scale of
	 Landscaping including new trees, garden areas, sculptures or other garden art works. 	the parks
	Car parking and access	As required from time to time but so as to retain the open space values of the parks.

Appendix 3 -

Key Vision Strategies & Management Objectives	Proposed Practical Steps to be Taken (subject to funding)	Success Factors (universal values)	Performance Measures
Encourage, promote and facilitate recreational pursuits in the community. S7.1 Develop appropriate, well designed, accessible open spaces uses in town centres.	1(a) Upgrade the parks by providing new or improved community facilities and plants and improving the general standard of maintenance.	Sociability, Access and Linkages, Uses and Activities Comfort and Image	1(a) Council's customer satisfaction surveys indicate increased customer satisfaction and use.
	1(b) Provide suitable park directional signage within the townships.		1(b) Suitable directional signage is installed and maintained
	1(c) Provide universal park information signs where appropriate.		1(c) Universal information signs are installed and maintained.
	1(d) Provide tactile signs on some facilities.		1(d) Tactile signs installed as appropriate.
	1(e) Consider formally naming the Taylors Road Reserve.		1(e) Name for reserve has been considered and approved.
Provide for passive recreational activities or pastimes and for the casual playing of games and improve the land in such a way as to promote and facilitate its use to achieve the other core objectives for its management.	additional trees at Taylors	Sociability, Access and Linkages, Uses and Activities, Comfort and Image, Value for Money	2(a) Seating and additional trees provided.

Key Vision Strategies & Management Objectives	Proposed Practical Steps to be Taken (subject to funding)	Success Factors (universal values)	Performance Measures	
S 7.5 Provide needed recreation and cultural facilities, activities and events (including youth facilities, riparian reserve/picnic facility enhancements, cultural venues and major park upgrades).	shelters in Civic Park and Eugenie Byrne Park.		2(b) Accessible picnic shelters provided.	
	2(c) Provide adequate security/amenity lighting around the parks.		2(c) Facilities and pathways are well lit.	
	2(d) Upgrade Memorial Park, with particular attention to providing accessible paths within Memorial Park and Civic Park, with accessible links to the toilet facilities at Town Hall		2(d) Park upgrade completed.	
	2(e) Provide additional play equipment and recreational facilities at Eugenie Byrne Park.		2(e) Additional facilities installed.	
	2(f) Provide accessible paths, and additional facilities at Taylors Road Park		2(f) Additional facilities installed.	
	2(g) Provide accessible path and facilities at the Dunbar Street Reserve.		2(g) Additional facilities installed.	

Key Vision Strategies & Management Objectives	Proposed Practical Steps to be Taken (subject to funding)		Success Factors (universal values)		Performance Measures		
	2(h)	Consider options for future day to day management of the land by community organisations such as a management committee.				2(h)	Management options reviewed.
	2(i)	Provide play equipment facilities at Ninth Street Park				2(i)	Additional facilities installed.
	2(j)	Install bollards/ fences or planting areas to minimise unauthorised vehicle entry onto parks and reserves where such activity is prevalent				2(j)	Additional facilities installed.
	2(k)	Improve access to toilets in parks where required				2(k)	Accessible toilets provided with disable access
Council's Other Objectives							
Public Safety and Risk Management Adequately address all public safety & risk management issues.	3(a)	Inspect the parks each six months to ensure that there are no risks to public health and safety.	Uses and Image	Activities, (Comfort and	3(a)	Inspection reports identify required works if any; action reports indicate remedial work has been done.
- Playgrounds	3(b)	Inspect the playground equipment twice yearly and repair, replace or remove any items identified as requiring attention.				3(b)	Inspection reports identify required works if any; action reports indicate remedial work has been done.

Key Vision Strategies & Management Objectives	Proposed Practical Steps to be Taken (subject to funding)	Success Factors (universal values)	Performance Measures
	3(c) Council will not permit access or egress onto the parks from private property unless Council has granted consent in writing.		3(c) No complaints of vehicles driving across the parks (other than service vehicles or authorised vehicles)
- Vegetation and built structures	3(d) Ensure that repairs are undertaken at the earliest opportunity and the area is made safe.		3(d) No complaints about the condition of the equipment or infrastructure
	3(e) Provide for car parking layby on Ninth Street boundary of Ninth Street Park – include accessible car parks.		3(e) Car parking layby provided
	3(f) Provide vehicle barriers at either end of Warradale Road Walkway/Drainage Reserve		3(f) Vehicle barriers installed.
- Infrastructure	3(g) Act promptly to requests for repairs to or maintenance of any facility or infrastructure within the park.		3(g) No complaints of long outstanding requests for action.
	3(h) Retain access track in Kipara Crescent Reserve for waste disposal vehicle		3(g) Maintain safe turning area for waste disposal vehicles minimising traffic risk

KeyVisionStrategies& Proposed Practical Steps to beManagement ObjectivesTaken (subject to funding)		Success Factors (universal values)	Performance Measures		
Bushfire Hazard Management To specifically provide for the management of bushfire hazards on the land.	4(a) Reduce the risk of fire on the land by regularly clearing litter bins and keeping the grounds clean and tidy.	Uses and Activities, Comfort and Image	4(a) No complaints of overflowing litter bins or of windblown refuse or debris littering the grounds.		
S1.1 Take account of Bushfire Hazard Management Guidelines or Policies	4(b) Abide by the provisions of the Wollondilly Bush Fire Hazard Management Plan in so far as the management of bush fire hazards on Council managed land is concerned.		4(b) Management of bushfire hazards is in accordance with the Bush Fire Hazard Management Plan as adopted.		
	4(c) Prepare a bushfire hazard management plan for Council's community lands/Crown reserves.		4(c) Bushfire hazard management plan adopted.		
	4(d) Future planting program in Kipara Crescent Reserve to retaining the existing track for the purpose of providing emergency vehicles an access facility		4(d) In the event of an emergency an alternate track is available for access to emergency vehicles and residents		
Traffic Management To provide for safe pedestrian and vehicular traffic within the parks.	5(a) Refer to 3(c) above	Access and Linkages, Uses and Activities, Comfort and Image	5(a) Refer to 3(c) above.		

Key Vision Strategies & Management Objectives	Proposed Practical Steps to be Taken (subject to funding)	Success Factors (universal values)	Performance Measures	
	5 (c) Develop accessible shared pathways within Civic Park and Eugenie Byrne Park.		5(c) Shared pathways developed.	
Economically Sustainable Development To ensure that any new landscape design and construction is in line with the Council's commitment to economically sustainable development.	6(a) Minimise the cost of grounds maintenance by ensuring that any new landscape design and construction makes provision for predominantly native plants that are drought tolerant, have little or no requirement for fertilizer application, that are suitable for use in a public area and are generally low maintenance plants.	Value for Money, Comfort and Image	6(a) Attractive landscape design that is appropriate to the use of the land and is cost effective to maintain.	
	6(b) Adopt best practice guidelines and controls for the use of chemicals.		6(b) No evidence of inappropriate use of chemicals.	
	6(c) Be conservative with the application of irrigation water.		6(c) No evidence of excessive use of water caused by over watering or by failure of the irrigation system.	
	6(d) Limit the amount of new built infrastructure; upgrade existing facilities where practicable.		6(d) New facilities constructed in accordance with the Strategic Management of Council's Assets Policy.	

Key Vision Strategies & Management Objectives	Proposed Practical Steps to be Taken (subject to funding)	Success Factors (universal values)	Performance Measures
	6(e) Construct new facilities so as to require a minimum of ongoing maintenance.		6(e) Low annual maintenance costs.
	6(f) Design new facilities to be energy-wise and water-wise to reduce costs.		6(f) Low annual energy and water costs.
Community Development – Building Social Capital			
Assets are provided where considered necessary to support Council's service delivery objectives.	7(a) Provide such facilities and amenities as are required to support and maintain the best interests of the community.	Uses and Activities	7(a) Facilities are sufficient to meet the established needs of the community and to support the delivery of recreational and cultural services.
Special consideration is given to the social and recreational needs of young people.	7(b) Consider the special needs of youth when planning new community recreational and social facilities.		7(b) A greater range of entertainment and recreational activities are available to youth.

Appendix 4A - Indicative Landscape Master Plan - Sixth Street Park, Warragamba

Appendix 4B - Indicative Landscape Master Plan - Ninth Street Park, Warragamba

Appendix 4C - Indicative Landscape Master Plan - Third Street Park, Warragamba

Appendix 4D - Indicative Landscape Master Plan - Kipara Crescent Reserve, Warragamba

Appendix 4E - Indicative Landscape Master Plan - Civic Park, Warragamba

Appendix 4F - Indicative Landscape Master Plan - Memorial Park, Warragamba

Appendix 4G - Indicative Master Landscape Plan - Fifth Street Park, Warragamba

Appendix 4H - Indicative Master Landscape Plan - Eugenie Byrne Park, Silverdale

Appendix 4I - Indicative Master Landscape Plan - McKay Drive Land and Taylors Road Reserve, Silverdale

Appendix 4J - Indicative Master Landscape Plan- Dunbar Street Reserve and Taylors Road Park, Silverdale

Appendix 4K - Indicative Master Landscape Plan - Warradale Road walkway/Drainage Reserve, Silverdale

Appendix 5 - Parks at Warragamba and Silverdale

Proposed Development Plan

Item	Action	Capital Cost (estimate)	Priority
1(a)	Upgrade the parks generally with additional park furniture, trees and shrubs, turf restoration etc	\$200,000	Medium
1(c)	Provide universal signs in the parks.	\$5,000	Low
1(d)	Provide tactile signs in appropriate locations	\$5,000	High
2(a)	Landscape improvements and recreational facilities at Taylors Road Reserve	\$150,000	Medium
2(d)	Upgrade Memorial Park including accessible pathways.	\$150,000	High
2(e)	Provide additional landscaping and play equipment at Eugenie Byrne Park.	\$80,000	Medium
2(f)	Provide additional facilities at Taylor's Road Park	\$100,000	Medium
2(g)	Provide additional facilities at Dunbar Street Reserve	\$70,000	Low
2(i)	Provide play equipment at Ninth Street Park	\$50,000	Medium
2(j)	Install Bollards/ fence in reserves	\$80,000	Low
3(e)	Provide off street car parking layby at Ninth Street Park	\$80,000	Medium
3(f)	Provide vehicle barriers at Warradale Road Walkway	\$5,000	Medium
5(c	Provide shared pathways at Civic Park and Eugenie Byrne Park.	\$80,000	Medium