

You are invited to attend the next Traffic Committee Meeting:

Date:	Tuesday, 9 July 2019
Time:	14:00
Location:	Council Chamber 62-64 Menangle Street

AGENDA

Picton NSW 2571

Traffic Committee Meeting

9 July 2019

The Local Traffic Committee is a Technical Committee of Roads and Maritime Services (RMS). The Committee operates under the authority conferred to Council by the RMS under the Transport Administration Act 1988.

Council has been delegated certain powers from the RMS, with regard to traffic matters upon its local roads. A condition of this delegation is that Council must take into account the Traffic Committee recommendations.

There are four permanent members of the Traffic Committee, each of whom has a single vote only. The members are representatives of the NSW Police Force, the RMS, the Local State Member of Parliament (for the location of the issue to be voted upon) and a representative of Council.

Order Of Business

1	Repo	orts	4
	1.1	Proposed Permissible Parking Signs in Narrow Residential Streets in Warragamba	4
	1.2	No. 2895 Remembrance Driveway, Bargo – Transport/truck Depot	9
2	Gene	eral Business	19
	No re	ports this meeting	

1 REPORTS

1.1 PROPOSED PERMISSIBLE PARKING SIGNS IN NARROW RESIDENTIAL STREETS IN WARRAGAMBA

File Number: 10623#57

EXECUTIVE SUMMARY

It is recommended that Council approve the trial installation of permissible parking signs within the selected narrow streets of Warragamba.

REPORT

At the Local Traffic Committee meeting held on the 14 May 2019, the Committee discussed the matter at length and agreed that further consultation be carried out with all Emergency Services who may require access to these narrow streets. A letter via email was sent out to NSW Police, RFS, SES, NSW Ambulance, Fire NSW, local bus companies, waste collection contractor and Sydney Water asking for feedback on the proposed permissible parking sign implementation.

All responses received and are presented to this meeting for consideration.

Consultation

This issue has not been raised and discussed in a community forum. Various Emergency Service and organisations were contacted via email to request feedback on the matter.

Financial Implications

Funding has been allocated and is available under vote 4402-5210-3627.

ATTACHMENTS

- 1. Warragamba permissible parking signs consultation letter
- 2. Feedback responses received in relation to consultation letter

RECOMMENDATION

That Council:

- 1. Approve the implementation of a trial installation of permissible parking signs at selected narrow streets in Warragamba at Third Street, Twelfth Street and Thirteenth Street.
- 2. If deemed successful approve the installation of additional signs on other narrow streets in Warragamba at the discretion of the Manager of Infrastructure Strategy & Planning.



Frank McKay Building 62-64 Menangle Street Picton NSW 2571 DX: 26052 Picton All Correspondence to PO Box 21 Picton NSW 2571 Telephone: 02 4677 1100 Fax: 02 4677 2339 Email: council@wollondilly.nsw.gov.au Web: www.wollondilly.nsw.gov.au ABN: 93 723 245 808

RURAL LIVING

Our Reference: Trim 1087#983

TO WHOM IT MAY CONCERN

PROPOSED PERMISSIBLE PARKING & GUIDE SIGN FOR PERMISSIBLE RESIDENTS' PARKINGS IN NARROW RESIDENTIAL STREETS IN WARRAGAMBA

The purpose of this letter is to consult with emergency services and other stakeholders regarding Council's proposal to implement a permissible parking sign within the selected narrow streets of Warragamba as a trial project for possible wider implementation if the trial is successful.

Reason for Council's proposal

The reason for the proposal is in response to concerns raised from property owners in Warragamba due to incident of penalty infringement notices (PIN) being issued for a number of vehicles that were parked on the footpath area within the road reserve in narrow residential streets in Warragamba.

This signage scheme has been developed in consultation with RMS and by applying the Australian Road Rule:

"Part 197– Stopping on a path, dividing strip, nature strip, painted island or traffic island (1) A driver must not stop on a bicycle path, footpath, shared path or dividing strip, or a nature strip adjacent to a length of road in a built-up area, unless:

(a) the driver stops in a place on a length of road, or in an area, to which a **parking control** sign applies and the driver is permitted to stop at that place under these Rules"

The permissible parking signs will allow vehicles to park, in part, on the footpath area – maintaining a minimum clearance of 2m between the property boundary and the vehicle to maintain pedestrian access, and a minimum of 3.5m of clear road carriageway for vehicles to pass. They would also be required to leave a clear distance between parked vehicles of 10m.

As a trial project, a few selected streets namely Third Street; Twelfth Street and Thirteenth Street will have these signs installed at the start of the road.

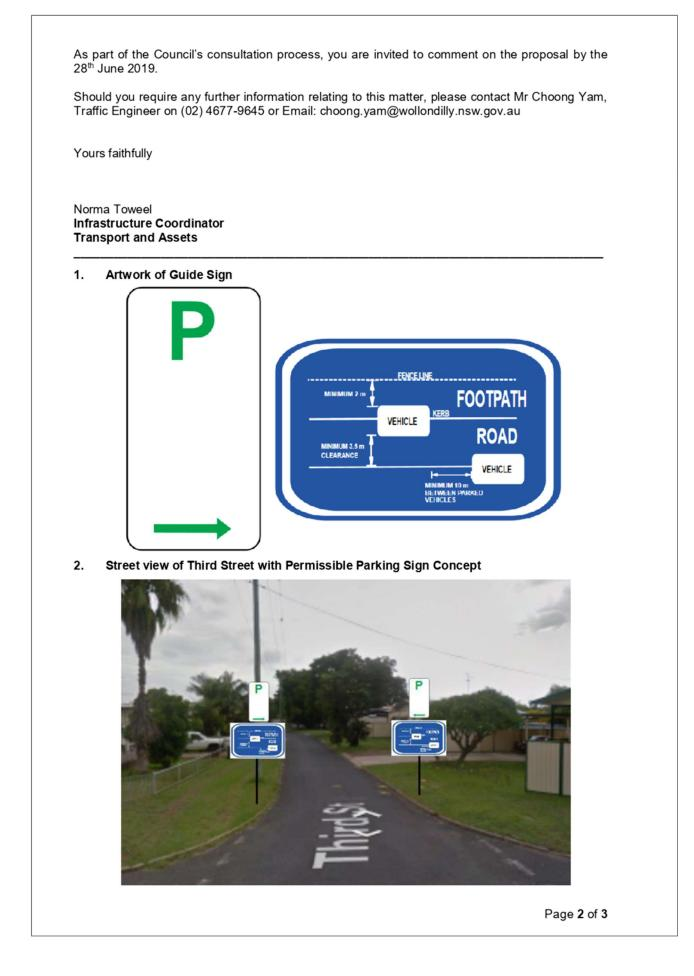
Attachments

- 1 Artwork of Guide Sign.
- 2 Street view of Third Street with Permissible Parking Sign Concept.
- 3 Typical permissible parking sign installation.


Consultation process

In order to ensure feasibility of the proposal and ensure that it does not impact on other road users, all stakeholders are encouraged to provide feedback and comments on the proposal. In particular, feedback is sought in regards to the practicality of formalising such parking arrangements and any issues that may be of concern for larger vehicles gaining access, should vehicles be parked in that manner. It is important to appreciate that vehicles must parked sensibly without hindering the traffic flow.

Page 1 of 3



3. Typical permissible parking sign installation.



Page 3 of 3

Feedback received from stakeholders in regards to the proposed trial project on implementing permissible parking signs on selected narrow streets in Warragamba

(a) NSW Rural Fire Service

"In principal this should work.

Some issues:

Positive:

3.5 mts is wide enough for fire appliance

Potential negative:

- There is not enough room for both property owners (across street) to both park (property too narrow) can see this happening and then there would not be 3.5 mt left (also neighbours disharmony as would turn into who gets there first to park)
- Allowance for wide mirrors/ opening doors etc.
- Larger vehicles or Truck parking
- If fire vehicle goes down street and needs to back out for whatever reason this could be very difficult with
 vehicles parked on both sides of road at various intervals
- Congestion if more than one fire vehicle needs access

Further comment –the chosen streets are the 'widest' in Warragamba and if trial is successful other streets may create problem due to narrow sections and corners which are tight. Perhaps consider reducing the pedestrian access width and allowing vehicles to park closer to fence boundary – but this may be a law requirement. Also the sign is really very confusing – had to really look at it to work out what was meant, locals will eventually work it out, but may prove difficult for visitors to area


Will be interesting to see how this works out."

317 High Street Penrith NSW 2150

E:shirtmat@colice.nsw.gov.a

(b) Nepean Police Area Command

"I have no objections with the proposed provided the sight distances are not diminished as outlined by Steve Grady. We will need some resolution on this point."



(c) Busways

"This project will not impact on Busways services however, I am slightly concerned in relation to permitting vehicles to park on footpath verges, especially near bus stops. The line of sight is crucial for not only passengers and bus drivers to see the bus approaching, or the passenger waiting at the stop, but also where young passengers such as school students are concerned.

P:0247219460 EN:74468 M 0430049420

I do believe that there needs to be a certain distance around bus stops, to be considered as a 'NO GO' area to provide a good clear line of sight for safety reasons."

(d) Busabout

"I agreed with Steve (Busways) it won't impact on our services but will limit the vision the drivers have as they approach a bus stop especially for younger/smaller school students and will impede their run.

I also agree with this statement from Steve "I do believe that there needs to be a certain distance around bus stops, to be considered as a 'NO GO' area to provide a good clear line of sight for safety reasons."

1.2 NO. 2895 REMEMBRANCE DRIVEWAY, BARGO – TRANSPORT/TRUCK DEPOT

File Number: 10623#58

EXECUTIVE SUMMARY

It is recommended that Council approve the proposed new property entrance and road improvements into the new transport/truck depot development at No. 2895 Remembrance Driveway, Bargo.

REPORT

Council has approved a development at No. 2895 Remembrance Driveway, Bargo for a transport/truck depot. The approval was granted on the 26 June 2017. The Transport Depot can accommodate a fleet of up to 19 Trucks. The trucks to be stored on site include bogies, semi-trailer, truck & dogs and truck & quads with a maximum permissible length of 20m.

The proposed development will create a new property entrance at No. 2895 Remembrance Driveway with improvement works on Remembrance Driveway including additional lanes with shoulder widening, line marking and signage (see attachments).

Roads and Maritime Services (RMS) has no objection for the proposed development.

Consultation

Neighbour notification and advertising in the local papers has been carried out as required by the development application process.

Financial Implications

This matter has no financial impact on Council's adopted budget or forward estimates. The proposal is funded by the Developer.

ATTACHMENTS

- 1. Property Entrance Plans
- 2. Letter in support from RMS

RECOMMENDATION

- 1. That Council approve the proposed new property entrance and road improvements at No. 2895 Remembrance Driveway, Bargo as per attached plans, with the final detail shown on the engineering plans being approved by Council's Development Engineer.
- 2. That Council approve the linemarking in accordance with RMS delineation manual section 6, figure 6.12.

PROJECT: TRANSPORT DEPOT DEVELOPMENT

PLANSET: EXTERNAL CIVIL WORKS

CLIENT: RETAIN FAMILY PTY LTD



LOCALITY PLAN NOT TO SCALE

LGA: WOLLONDILLY SHIRE COUNCIL

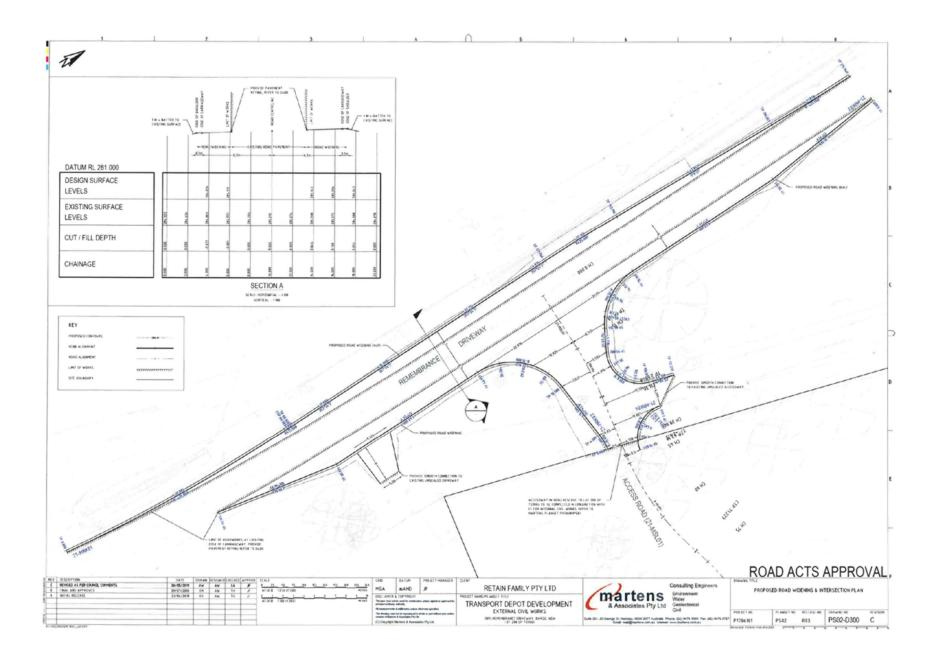
2895 REMEMBRANCE DRIVEWAY, BARGO, NSW LOT 200 DP 733965

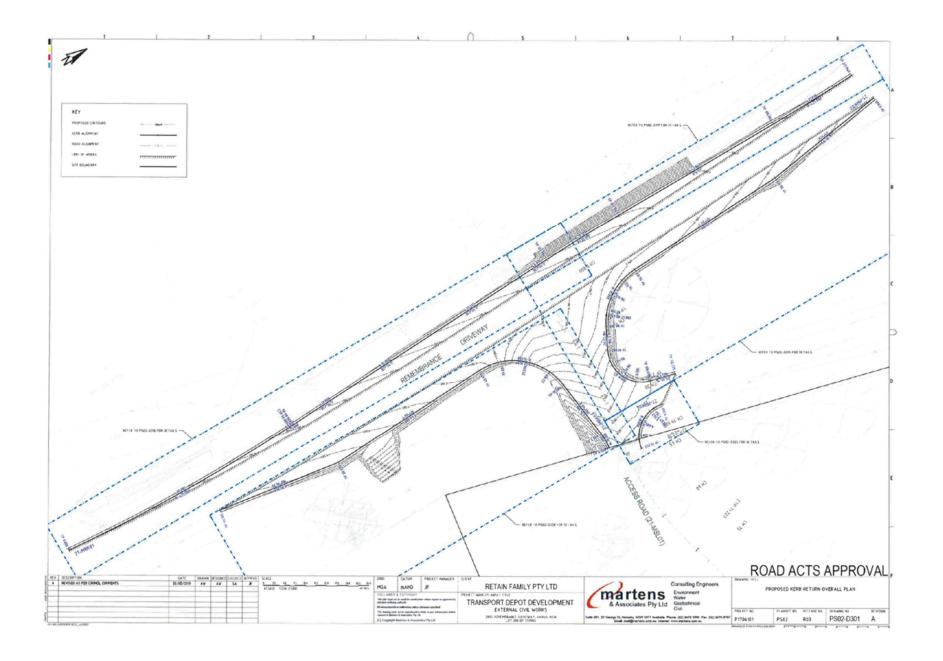
DA 010.2016.00000460.001

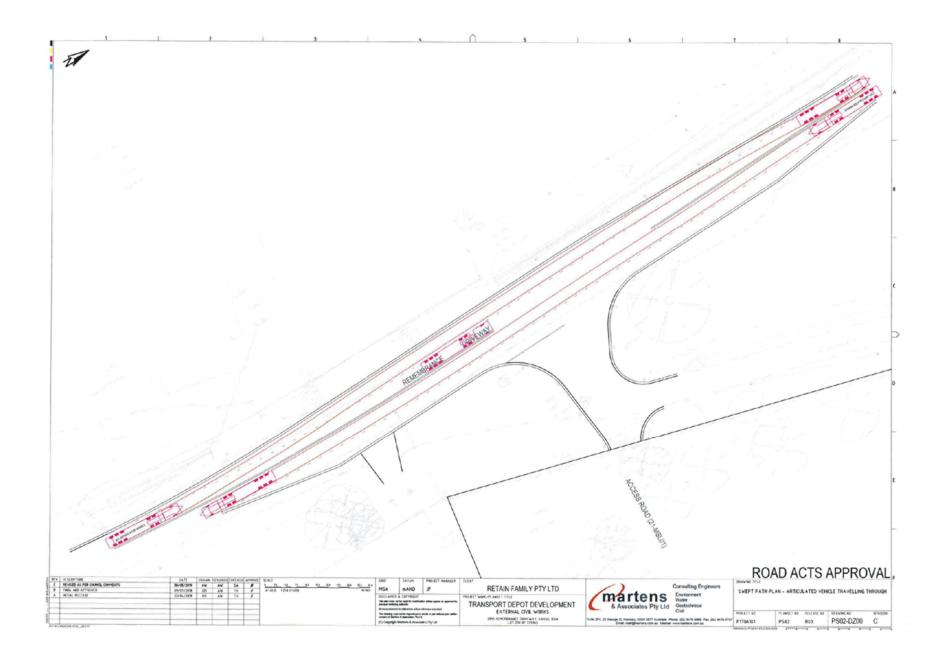
	O SCRETER		1												RO/	AD A	CTS	APPRO	VAL,
1		DATE	ORAN	01964	FORCE C	ED AFFRY	D SCALE	680	DATUM	PROJECT MANAGER	CLENT				DIMMING TITLE				
<u> </u>	REVISED AS PER COUNCIL COMMENTS	30/45/2015	A.A.	AM	5.4	1					RETAIN FAMILY PTY LTD	- 1		Consulting Engineers					
(O	FRAL AND AFFRONCO	09/81/2018	-04	AN	101	9	1			1	RETAIN PAMILT PTT LTD	- 1				0	OVER SHEET		
Å	METING RELEASE	29/84/2019	¥1	AW	34	1		president and president		and the spot a spont to	TRANSPORT DEPOT DEVELOPMENT	-	& Associates Pty Lt						
J				-	_	-		The dealing read	indicagodatad	is while or pair subset prior without	EXTERNAL CIVIL WORKS			CM	PH0.E(1.ND	PLANSET NO	FELFAS/ NO	DRAWING INC	H VISION
Ł	LINUAR BUI ALTER	-	1			-	-	(Copper)	Hafine & Asso		2015 REPENDENNET ORVEWAY, BARSO, MSW 1.07.200 (Pr. 233565	-	Sulle 201, 20 George 14, Hansely, NOW 2017 Australia Email: real@markera.com.au_bdar	Phone: (02) 3476 9995 Fex: (02) 3476 8761 ref. www.madene.com.au	P1706101	P502	R03	PS02-A000	С

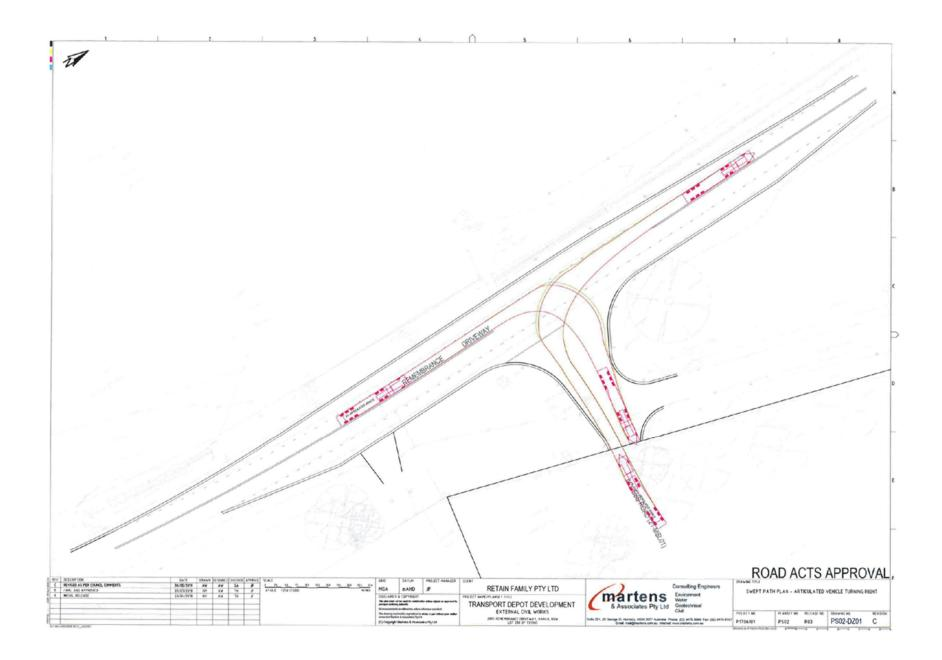
DRAW	ING	LIST	
DWG No.	REV	DWG TITLE	1
GENERAL	Ľ		
PS02-A006	K	COVER SHELT	
P542 A054	k	DOVELOPHENT OVERVEW PLAN	- 1
CONSTR	έπο	N MANAGEMENT WORKS	
PLE2 # 100	K	STORENT & FRESCO CONTROL PLAN	
PL87 8 118	6	SEDMENT & EROSON CONTROL OF TALLS	
EARTHN	now s		
2543-7166		KARTIN/DEK GRADING /LAN	
P582-7584	£	CARTINORES CUT & /KLI PLAN	
ROADWO	eve.		- 1
P542 0180		IPROPOSITO READ WIDENING & INTERSECTION PLAN	
P542 2101		PROPOSID JERS RETURN OVERALL PLAN	- 1
P\$42-2385	F	PROPOSID ACCESS ROAD I21-HSLIDE LONG/TUDINAL SECTION & TVINCAL SECTION	8
1542-0318	F	PROPOSED REAR RETURN Q1-PREDE PEAN AND LONGITUDINAL SECTION - SPEELT 1	
P(42-2)(1	F	PROPOSITO KERRI RETURN D'S PRIKERE PLAN AND LONGEUDINAL SECTION - SPEET 2	- 1
P582-03%	1	PROPOSED KERS RETURN (25. HRK#2) PLAN AND LONGTUDINAL SECTION	
P582-0325	1	INTERNAL DISCHARTER OF MERSON PLAN AND LONG TUDINAL SUCTION	
P542-0325	F	PROPOSIO KERE RETURN (21 MIKERI PLAN AND LONGTLOBAL SECTION	
1542-0290	1	SWIPT PATH PLAN - ARTEULATED VEHICLE TRAVELLING THROUGH	- 1
1542 4281	8	SWEPT PATH PLAN - ARTICULATED VEHICLE TURNING REH?	
P542-3262	*	SWEPT PATH PLAN - ARTE JLATES VEHILLE TURNING LEFT	
FINAL OF	VE W	ORXS	
1542-5680	1	PAYEMENT, SIGNAGE & UNEMAINING PLAN & OCTALS	- 1
GENERAL	LEG	END AND NOTES	
P542-2290	8	TOTNIRAL NOTES - SHEET I	- I.
1542-2241		GENERAL MOTES - SHEET 2	<
P542 2282	1	GENERAL MOTES - \$4007 3	
PS40 (28)		GENERAL MOTES - SHEET &	

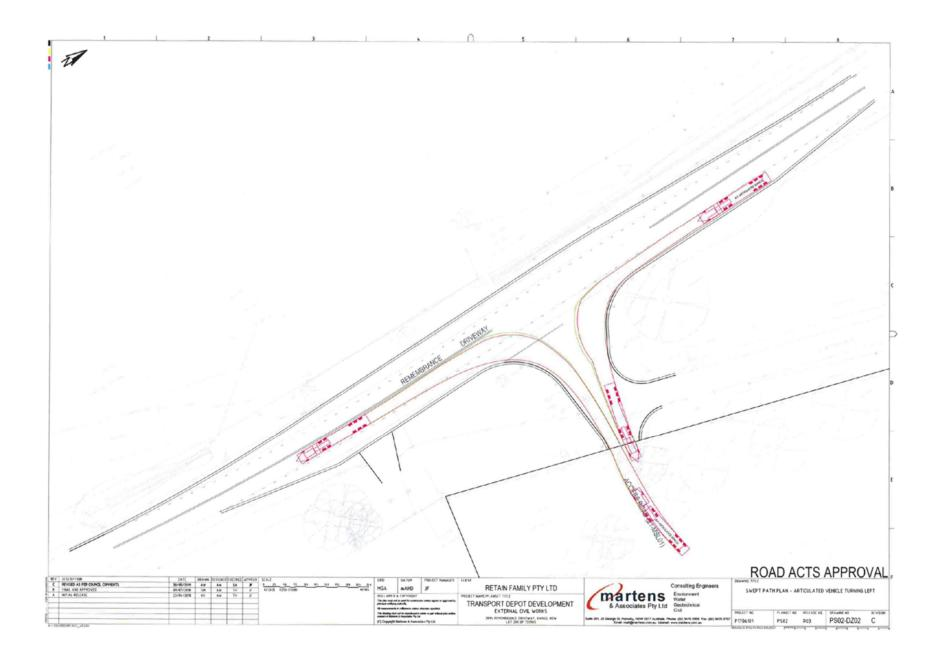


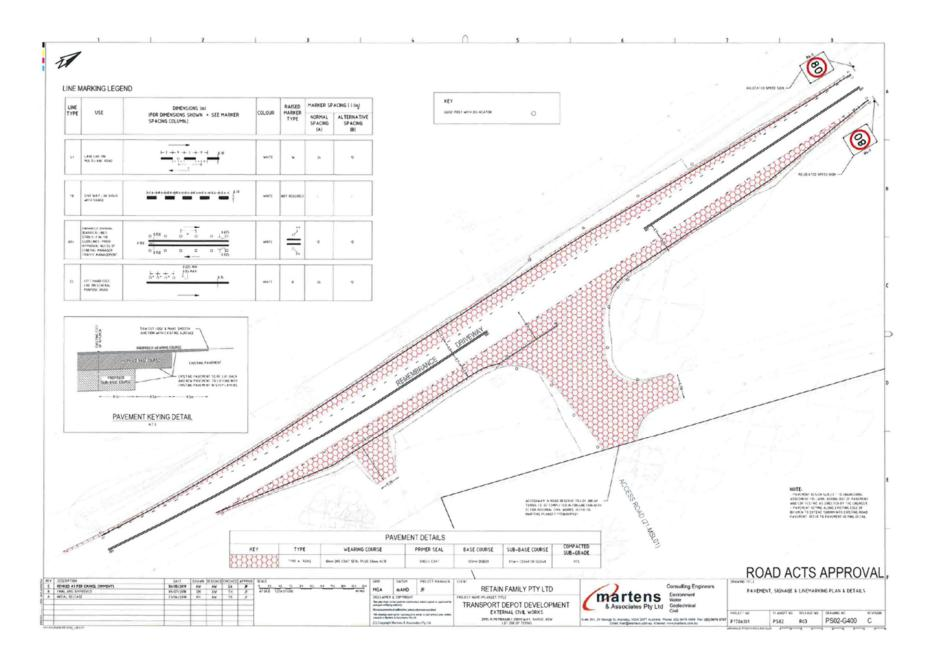












Our Ref: STH15/00123/02 Contact: Melissa Steep 4221 2771 Your Ref: 010.2016.00000460.001	Roads & Maritim
29 July 2016 Mr E Weston Wollondilly Shire Council council@wollondilly.nsw.gov.au	WOLLONDILLY SHIRE COUNCIL TRIM NO. DDIO: DOILG: 460 1 PROP. NO. 2 9 JUL 2016 AUTH. NO. ASSIGNED TO: E. WESTON
DEVELOPMENT APPLICATION 01 REMEMBRANCE DRIVEWAY, BAR	0.2016.00000460.001 – LOT 200 DP 733965, 2895 RGO, TRANSPORT DEPOT & ASSOCIATED WORKS
Dear Sir,	
Roads and Maritime Services (RMS) subject development application.	refers to your letter dated 11 July 2016 regarding the
Remembrance Drive (at this location Shire Council.) is a regional classified road, managed by Wollondilly
that it is more appropriate for council	of involvement on classified regional roads and considers s to determine if proposed access arrangements are ve (i.e. acceptable in terms of safety and efficiency).
	ncil to assess the traffic implications of this development
Act, 1993. Should the developer be a arrangements to Remembrance Drive	ccess arrangements to Remembrance Drive would require d concurrence from RMS under Section 138 of the Roads ble to demonstrate to Council that the proposed access eway are acceptable and comply with relevant standards, der Section 138 of the Road Act, 1993.
Upon determination of this matter, it w	would be appreciated if Council could email a copy of the evelopment.southern@rms.nsw.gov.au.
Yours faithfully,	
K Wether	
Kendrick Westlake A/Manager Land Use Southern Region	
Roads & Maritime Services	
	Street, Wollongong NSW 2500 PO Box 477 Wollongong East NSW 2520

2 GENERAL BUSINESS

No reports this meeting